



Gaborone, Botswana 2018

# Dr Diane Dumashie, FRICS FIG Vice President

Shifting the Paradigm: Land Professionals' Relevance in a Transformative world

> Botswana Institute of Geomatics Africa Regional Network Gaborone, Botswana 16th to 18th October 2018

# **Transforming Our World**



## The 2030 Agenda

An agreed global and united policy to manage and **transform the social**, economic and environmental dimensions of humanity and our planet

17 SDG's defined the new universal development agenda relating to urbanisation and rural settlements.

**Our deliberations:** The importance and influence of Smart Cities on our profession

- Internal professional adaptation, and
- External professional outreach

FIG

## **Urbanisation** Urbanisation is a powerful driver of economic development and social mobility. It is also a catalyst for technological smart progress. Africa is no exception. • We are home to the fastest growing cities. • **11** SUSTAINABLE CITIES AND COMMUNITIES It is estimated that half of Africans will be living in cities by 2030..... This is fundamentally positive. H.E President P Kugame, Launch of Smart Africa blueprint for smart sustainable African cities (2017)



# **Objective**

Are we being smart enough about Smart?

FIG and ARN evidence base:

 How Land professionals could best serve the global agenda to transform it into implementation

Can we remain relevant in the Transformation of our world and Shift the Paradigm?



# Overview

- 1. FIG International Reach
- 2. The Global Agenda
- 3. Moving to the high ground
- 4. Dealing in Global Trends
- 5. Final Remarks

Gaborone, Botswana 2018



# 1. Overview

# **1.FIG with International reach**

- Who
- What
- How
- 2. The Global Agenda
- 3. Moving to the high ground
- 4. Dealing in Global Trends
- 5. Final reflective words

# FIG Who: International Federation of Surveyors

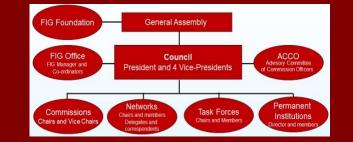


## FIG:

- · Members organisation,
- Comprising national associations, academics, and corporate members
- · Drawing from over 120 countries

Gaborone, Botswana 2018

# FIGwhat: Global Members Organisation



- General Assembly oversight and voting
- Council: President and 4 VP's over a 4 year term (2015-18)
- Other administrative bodies
  - 3 Networks: Young Surveyors, Regional Capacity development (Africa + Asia Pacific), Standards.
  - 10 Commissions (ACCO)

# How: Contribution

## **Professional Development**

- Global forum for professional discussions and interactions
- Conferences, symposia, commission working groups, .....

## **Institutional Development**

 Institutional support for educational and professional development at national and international level

## **Global Development**

- Cooperation with international NGO's such as the UN agencies, World Bank, and sister organisations
- Joint activities and common policy-making to reduce poverty and encourage sustainable development

# Depth of experience (2014-18)





- Activity and outputs with Commissions:
- 1.Professional standards & practice
- 2.Professional Education
- 3.Spatial information management
- 4. Hydrography
- 5. Positioning and measurement
- 6.Engineering surveys
- 7.Land management & cadastre
- 8.Spatial planning and economic development
- 9.Valuation and real estate
- 10.Construction economics

Gaborone, Botswana 2018



## 2. Overview

1.FIG with International reach

2.The Global Agenda

- SDGs
- The World awakes to Land
- Good land governance
- 3. Moving to the high ground
- 4. Dealing in Global Trends
- 5. Final reflective words

# **Transforming Our World**

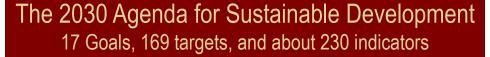


## UN Sustainable development summit Sept 2015

- An agreed global and united policy to manage and transform the social, economic and environmental dimensions of humanity and our planet
- Blueprint to guide us for next 15 years with greater accountability than the MDGs

Gaborone, Botswana 2018

FIIG





# SUSTAINABLE GOALS

GOAL 1	End poverty in all its forms everywhere
GOAL 2	Zero hunger; achieve food security and improved nutrition and promote sustainable agriculture
GOAL 3	Good Health and well being: ensure healthy lives and promote well-being for all at all ages
GOAL 4	Quality education; ensure inclusive and equitable quality education and lifelong learning for all
GOAL 5	Gender equality and empower all women and girls
GOAL 6	Clean water and sanitation; availability and sustainable management of water and sanitation for all
GOAL 7	Affordable and clean energy; access to affordable, reliable, sustainable and modern energy for all
GOAL 8	Decent work and economic growth; sustained, inclusive economic growth, full and productive employment and decent work for all
GOAL 9	Industry, innovation and infrastructure; resilient infrastructure, inclusive and sustainable industrialization and innovation
GOAL 10	Reduced inequality within and among countries
GOAL 11	Sustainable cities and communities; make cities and human settlements inclusive, safe, resilient and sustainable
GOAL 12	Responsible consumption and production; sustainable consumption and production patterns
GOAL 13	Climate action; combat climate change and its impacts
GOAL 14	Life below water; conserved and sustainably use the oceans, seas and marine resources for sustainable development
GOAL 15	Life on land; protect, restore and promote sustainable use of terrestrial ecosystems, sustainably manage forests, combat desertification, and halt and reverse land degradation and biodiversity loss
GOAL 16	Peace, justice and strong institutions; peaceful, inclusive societies for sustainable development, access to justice for all and effective, accountable and inclusive institutions at all levels
GOAL 17	Partnerships for the goals; Strengthen the means of implementation and revitalize the global partnership for



1 II 84948	200		4115	°=	6 <b>V</b>
2	****	9000000	10	ABER	200
ын С		15 ::		" ***	GOALS

- 6 SDG goals with land component:
- G1: Ending Poverty (tg4)
- G2: Zero Hunger (tg3)
- G5: Gender Equality
- G11: Sustainable Cities
- G13: Climate Action
- · G15: Life on land

Recognising

 Land is cross cutting: it is the root of how our societies operate (econ/social/ env)

8

FIG





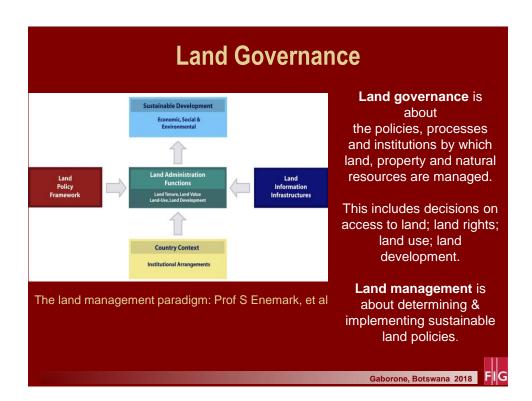
DIFICIONS FOR GLOBAL REPORTING INCOME FOR GLOBAL REPORTING INCOME AND INCOME AND INCOME OF THE OBSERVACE

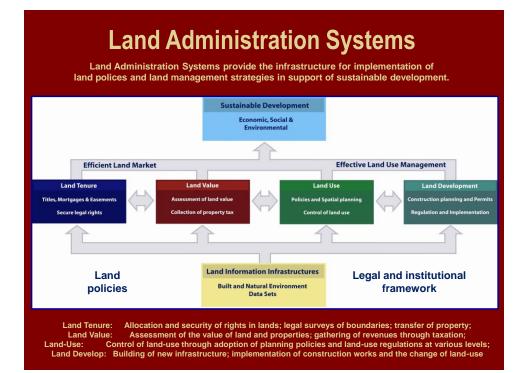
- Implementation will require good policy, science, technology and <u>data</u>
- Measuring and monitoring, from local to global requires 'data'.. But where does <u>data</u> come from, and in a sustainable manner?
- Effective monitoring is essential, so
- GLTN/WB/ MCC aiming to develop a set of core land indicators to measure tenure security (2014)
- A lack of, and non transparent <u>data</u> makes risk mitigation difficult, so underpinning the need for stronger institutional capacity.

...good governance and land

Gaborone, Botswana 2018

FIG







# 3. Overview

- 1.FIG with International reach
- 2.The Global Agenda
- 3. Moving to the high ground
  - What: The wider global agenda
  - How: Stories from African Land Professionals
- 4.Dealing in Global Trends
- 5. Final Remarks



# **How: People & Partnerships**



Stories from FIG Land professional working as Agents of Change:

i. Collective: Africa network

ii.Collaborate & Create: Action toolsiii.Communicate: Generational diversityiv.Coordinate: International policy, andv.Contribute: International policyvi.Connect: emerging......

# The Big Picture – ARN 2009+



Responsibility to step back

- The long term public interest
- Understanding and adapting global trends that affect us locally

In context of our working world, We need to:

- Re-examine long standing assumptions
- Think imaginatively about how the world may change
- Reshape professional responsibilities
  and accountabilities.....

# (ii) Communication: Across the Generations

- Younger generations: digital quick and promoted new approaches in our outputs.
- Recognising Four generations beginning to be reflected the workplace, consequently
  - Greater inter-generational understanding is needed
- Attracting young talent our profession has to remain relevant and attractive to future generations.



Gaborone, Botswana 2018

# (iii) Collaborate & Create





- Collaborative ARN Workshops, highly participatory
- Outcome is action orientated
- Create Tools in context of MDGs then SDG's
- Developed for Member Associations to progress, disseminate, build upon
- SDG themes included: Mentoring, VGGT's, Infrastructure, Big Data and Leadership skills

# (iv) Co ordinate: Responsible Governance of Tenure - VGGT's



## International soft law

 Adopted by the world community, setting out principles and practices that can be used to improve the governance of tenure.

## ARN 2016- Ivory Coast, Abidjan

- Theme: Working to ensure good land governance: What you can do about it" to build future resilience
- With Federation of French Geomatics Surveyors
- Promoting Anglophone & Francophone (challenges accepted)

Gaborone, Botswana 2018

# (vi) Contribute


- FIG Mandate: Joint activities with sister organisations and common policy-making to reduce poverty and enforce sustainable development
  - GGIM
  - F4P
  - NUA
- Significant change in attitudes toward land with the rise of human rights law and the proposals in the MDG/ SDG



## Contribute....UN Global Geospatial Information Management



- Mandate (part) to provide a platform for the development of effective strategies on <u>how</u>
  to build and strengthen national capacity
  on geospatial information, and
- Includes an expert group on land administration and management
- Aiming to increase the amount of standards e.g. geodetic framework, and guidance to the geospatial community (Kadaster and FIG VP Mikael Lilje)
- Output so far: 2014 guide to standards in geospatial information management
  - My Plea, African professional representation







# 4. Overview

- 1.FIG with International reach
- 2.The Global Agenda
- 3. Moving to the high ground

## 4.Dealing in Global Trends

- Global to Local
- Trend watching
- Being Smart
- 5. Final Remarks

# **Global to Local**



- After all development happens locally, it is
  - where people and grassroots campaigns push their governments to do their jobs;
  - where NGOs and social enterprises find creative solutions to seemingly intractable problems;
  - where responsible business create jobs and innovation;
  - where visionary leaders cut fuels subsides and leave office when they are meant to.

(Devex Dec 2015)

# Trend: Is it all about Big Data?



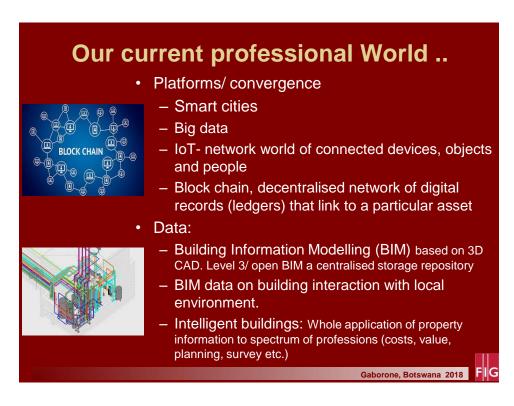
## Big Data (BD) Defined:

- Refers to large, complex data sets that cannot be analysed using traditional data analysis techniques
- Spatially referencing BD is impacting every aspect of the survey profession
- We recognise the need to understand

   What it is &
   What it is &
  - To engage with its implications.



Recall- Thought leadership ARN workshop 2015 Generational Diversity and Technology in the Land Professionals Sector, Hosted by Institute of Surveyors in Kenya (ISK) Supported by Thomson Reuters



# **Trend: Smart Cities and Data**



The development of Smart Cities & Urban Big Data go hand in hand

# **Smart cities: Definable?**

Beyond the Rhetoric: 2019 African smart cities summit

- Cities declare their intention to become smart cities, initiate smart city programs and deploy smart city technologies
  - After all, a strategic driver for regeneration and growth, employing information and communication technologies for sustainable economic development and fostering new forms of collective life....
- It appears that a well delineated and agreed definition is lacking
- Ultimately it uses networked digital technologies and urban big data to tackle a range of issues such as
  - improving governance & service delivery, resilient critical infrastructure, local economy growth, better mobility, gaining transparency & accountability, increasing safety and security – using a wide range of smart city technologies.

Gaborone, Botswana 2018

# What is a Smart city? .....

Differing views, Principally about :

- **1 digital instrumenting cities** to change how urban infrastructures and city services are configured and managed.
- <u>Vision</u>- networked, digitally enabled devices directly embedded into the fabric of cities- digital cctv, smart meters, sensor networks
- **2 Improving urban policy, development and governance** by using advances in ICT to creativity, innovation, participation.
- <u>Vision</u>- e govt, publishes open data, citizen centric city performance, nurture start up programs, actively leverages technologies and data.
- 3. using digital technologies and ICT to promote a citizen centric model of urban development to social innovate & social justice
- <u>Vision</u>- a smart city promoting smart society that provides equal opportunities, serves local communities and reduces inequalities

Gaborone, Botswana 2018

# Geographical Variations (broad based)



.....Not mutually exclusive

- Europe/US = concerned with improving the efficiency of city services, creating resilience and sustainability, strengthening security and control, and fostering economic development
- China, India, Africa= a way of enabling modernisation and national development, responding to population growth/ migration, managing economic & urban transitions
- The retro fitting or building from scratch (e.g. Songdo/ South Korea, 100 planned in India)

## **Expectations**



- Central to the creation of smart cities is precisely about making cities data-driven, enabling city systems and services to be responsive to and act upon data, preferably real-time data.
- It is no coincidence that the drive to create smart cities dovetails with the unfolding data revolution i.e a
  - Smart economy
  - Smart government
    - Smart mobility
  - Smart environments
    - Smart living
  - Smart people.....

Gaborone, Botswana 2018

Gaborone, Botswana 2018

Are we being smart enough about Smart?

Can we remain relevant in the Transformation of our world and Shift the (OUR) Paradigm?

# African thought leadership



Launch of 'Smart Africa Blueprint for Smart Sustainable African Cities (2017)

Africa is no exception.

- Urbanisation is a powerful driver of economic development and social mobility. It is also a catalyst for technological progress......
- We have to plan ahead, and adequately for urban expansion by anticipating the higher standard of public services, housing, liveability and economic opportunity.
  - Connect
  - Innovate
  - transform

# Reference





Smart Africa:

Alliance of 14 Member states http://smartafrica.org/membership-andsponsors/member-states/

Blue print is explained....

Gaborone, Botswana 2018

Gaborone, Botswana 2018

FIG

# **Defined: What is a Smart City**



- Leaders and citizens use data, information and knowledge to ensure a co- related resilient & sustainable future,
- Achieved by
  - Inclusive data- led management and planning
  - Efficient community based infrastructure and services
  - Localised and shared innovation and economic development

Gaborone, Botswana 2018

# People- citizens



- Cities are built by people for people and big data can be used to glean greater knowledge of how cities function for their residents
- Increasingly big data is recording these spatial interactions sometimes overlaid with temporal referencing, and interaction with the infrastructure and the environment.
- Leads us onto People, Talent and....

# Trend: Talent And Data



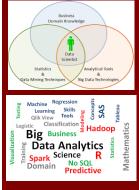
**Historically** data has formed part of land (all) professionals expertise; this is increasingly moving into the public domain

Lacking in the right skills is "a significant and pressing challenge (Mckinsey 2011)

- **Data applications** are fast: Volume, Velocity and Variety
- Clearly includes AI- Noting that the fields/ professions least under threat are those that require more creative intelligence
- Importantly, conversion from analogue to digital is generational, young people entering the profession now will only have known a digital environment.

## **Talent - Jobs and skills**

There is a talent gap that will affect the ability of firms Governments to maximize the potential of big data (Hoskins 2014) & ARN 2016



Graphics, both: Petaa Bytes Analytics Pvt. Ltd

- Three specialist expertise are needed:
  - Domain: deep theoretical factual and practical knowledge of the field (many of us trained when data was scarce!)
  - Data: familiar with how data collected and curated and relationship been modelled objects and digital representations
  - Analytical: and managerial to SWOT and to teach others!
  - (and **probably** Project management)

FIIG

# Attracting Talent (RICS)



Our organisations need

- <u>Diversity & Inclusivity</u> have people from different backgrounds who think differently and can share a wide range of experiences
- Four generations in the work place, collaborative working.
- <u>Show case the reputation that it is valued and that it can</u> (and does) offer exciting careers with <u>a social purpose</u>
- Above all, young people entering the profession now will only have known a digital environment



# 5. Overview

- 1.FIG with International reach
- 2. The Global Agenda
- 3. Moving to the high ground
- 4. Dealing in Global Trends

## **5.Final Remarks**

- Stepping up
- Shaping

Gaborone, Botswana 2018

# Surveyors Stepping Up - 3 Pillars of Influences?

(K Bell WB/ FIG WW 2016)



#### **Policy framework**

- Political awareness
- Evidence based policy
- Inter-governmental
- Decision making
- Influence

#### Science and technology

- Measure, model and monitor
- Data integration
- Provide the evidence
- Innovation, tools and outcomes

#### Sustainable development

- Local to global issues
- People, cities
- Livelihoods
- Ecosystems
- Development

Gaborone, Botswana 2018

# What is the Paradigm shift?

**11** SUSTAINABLE CITIES AND COMMUNITIES



 Over the years, ARN has developed thought leadership aligned to Global trends specifically in the context of the UN indicators (MDGs & SDG's)

## Provocative thoughts:

- As a profession, do we do enough to be part of this reality?
- Is our professional paradigm shift all about Data and Talent?

# <section-header><image><image><image><section-header><section-header><image><image><image><image><image><image>

# ARN: Rewarding and Thanks to.....



## **Our Hosts:**

- Institute Surveyors Kenya (ISK), Kenya
- Fédération des Géomètres Francophones (FGF) and L'Ordre des Geometres-Experts de Cote d'Ivore (OGECI),Ivory Coast,
- INES- Ruhengeri, Rwanda,
- Botswana Institute of Surveyors (BIG)....



# The Future We Want to Shape



Cities are where the battle of sustainable development will be won or lost (food security, rural sustainability etc.)

To remain relevant we must be part of the Paradigm Shift and to be Adaptive and Agile

FIG



