Recovery Activities 2011-2016 Tohoku Earthquake and Tsunami

Kengo Okada CEO RIPRO Corporation Okayama, Japan



. . .

2011 Activities			
damaged area Of 2011.3.11 in Japan	Number of deaths	The number of the missing people	
Fukushima	3626	225	
Miyagi • Kesennuma	10548 1214	1240 221	
lwate • Ofunato • Rikuzentakata	5131 419 1602	1125 79 205	Ohfun
			Japan Miyagi Fukushima

Marker is active after Tsunami 2011



2011 Fukushima 40km from Nuclear plant



Otsuchi town/IWATE Prefecture












Ofunato City / Iwate










Tsunami Plastic Information Marker

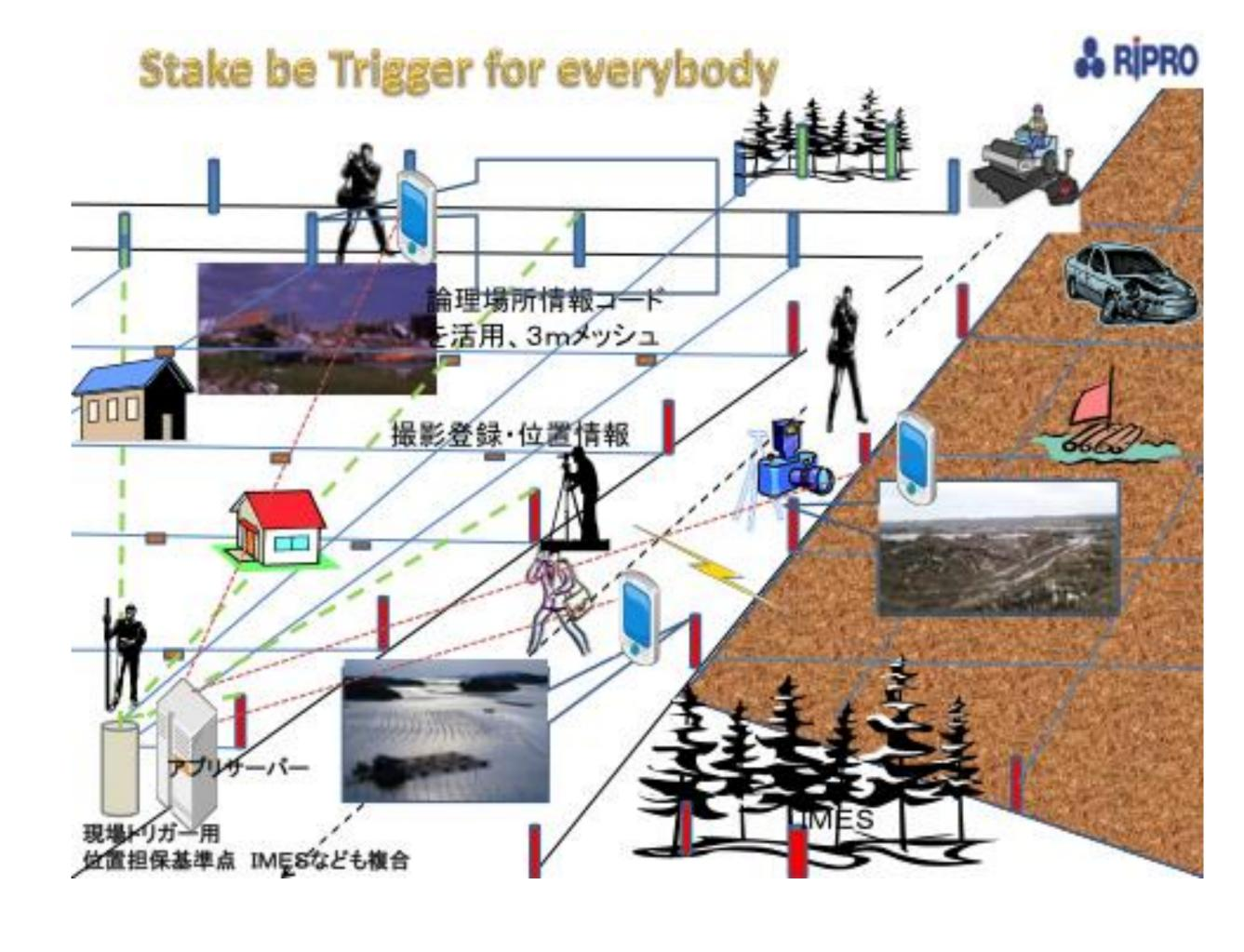
Analog Marker→**Cyberspace**



First Idea Image of Tsunami Stake by kengo & RIPRO



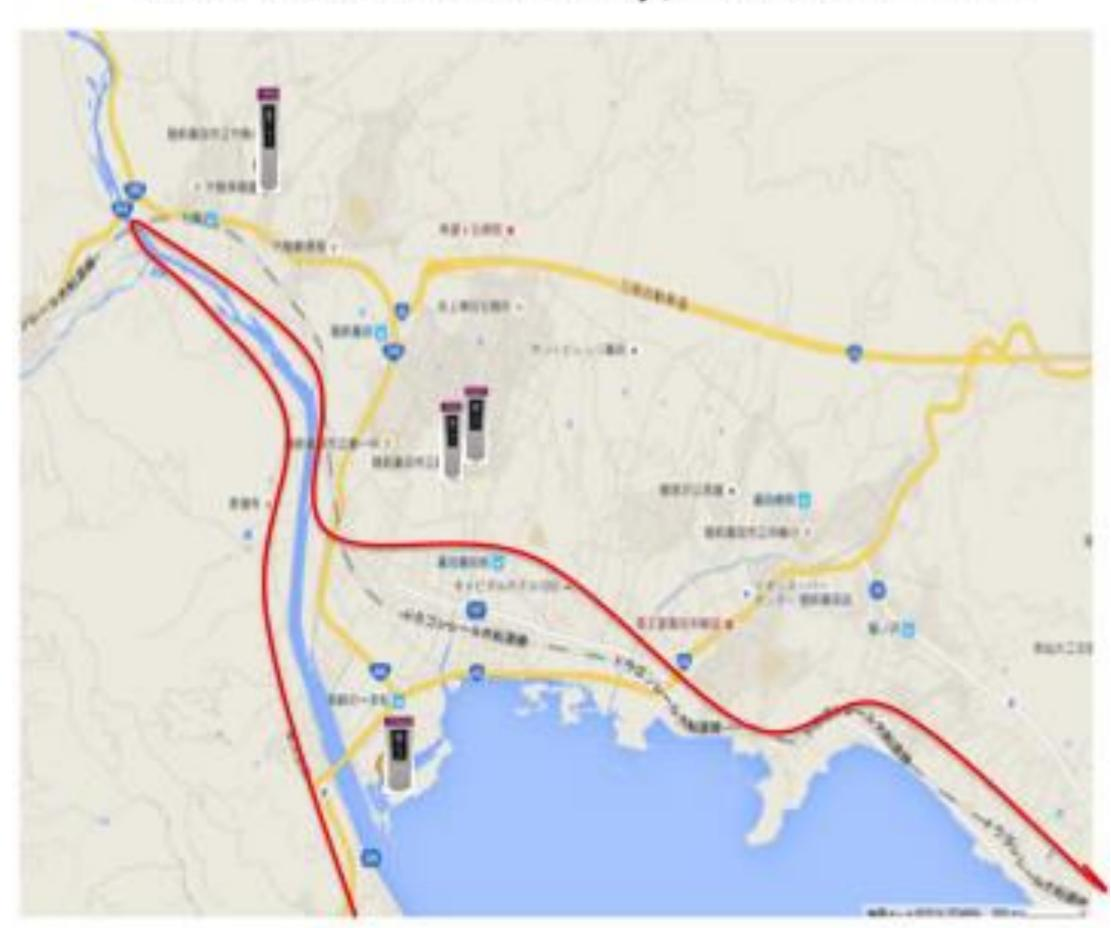




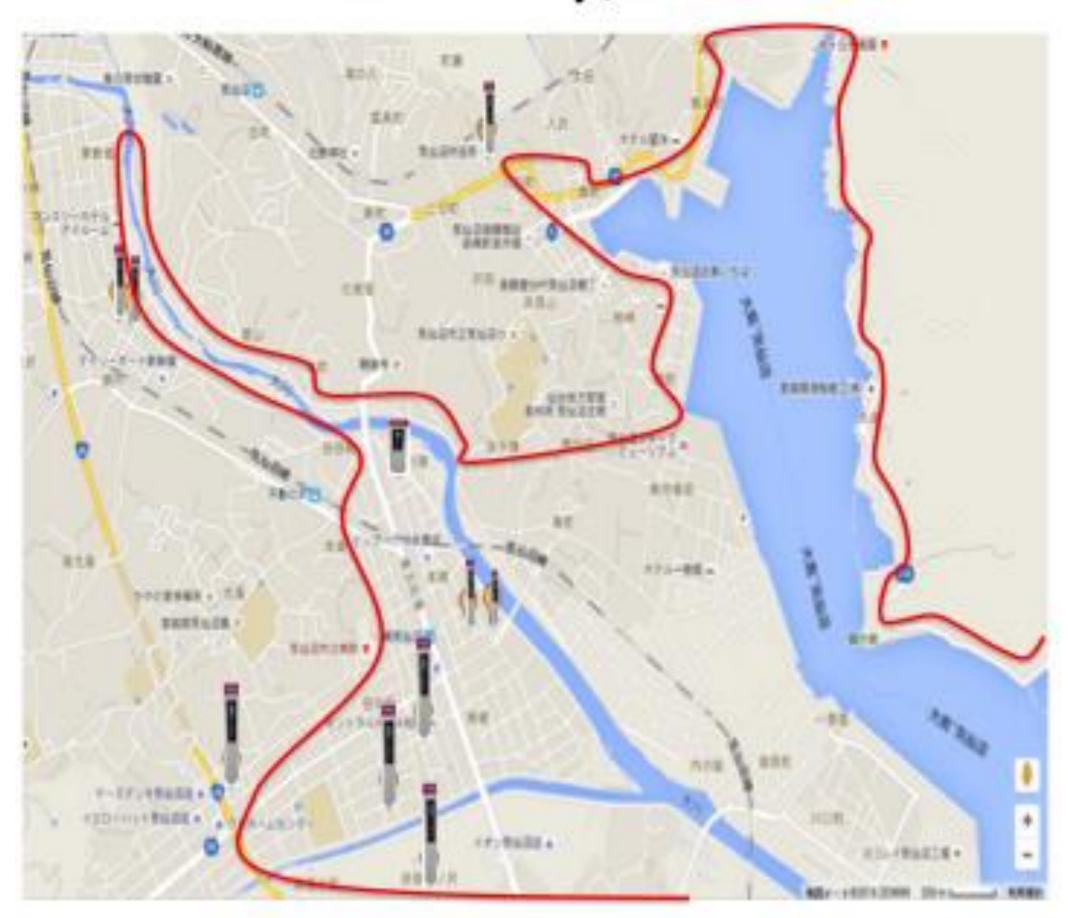
Ofunato city/Iwate Pref.



Rikuzentakata city/IWATE Pref.



Kesenuma city/IWATE Pref.



Purpose for activities

- 1, Archive
- 2, Convey to post-century
- 3, Smiling Again



First Tsunami Information Marker Ceremony 2011 August





2013 July Ceremony

&RIPRO

■Miracle Pine/Rikuzen-Takata



Its a symbol of the Rikuzen-Takata city's recovery efforts.

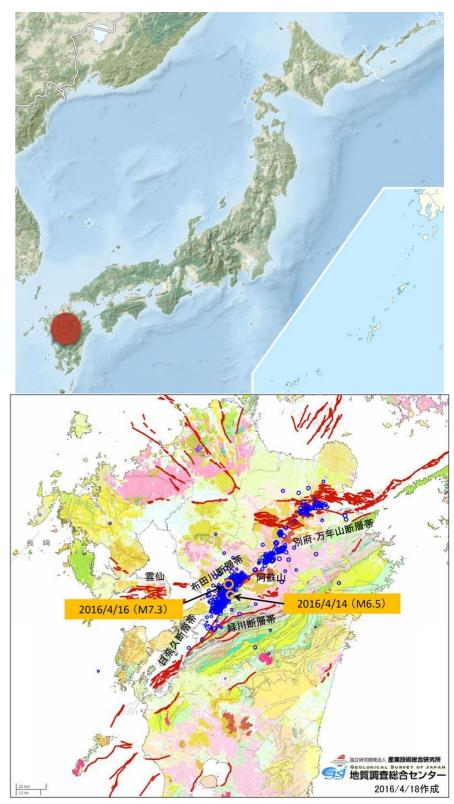
Graduation time capsule by information marker at Rikuzentakata Elementary School 2013





Kumamoto Earthquake April 14, 2016

- 48 killed
- Over 1000 people injured
- Over 2800 houses damaged
- 100,000 people evacuated
- Lifeline damage: 90,000 houses without water; 180,000 houses without electricity



Magnitude

Earthquake Information Max Magnitude 7.0Mw Depth about 10km Seismic intensity over 620 times Means every 15 minutes they had earthquake













