

Kadaster in the Netherlands Paula Dijkstra 9 June 2016

Cadastral surveying

Cables and Pipelines

Land Registry

Multi-purpose organisation

Land consolidation

Key Registers Information node eGovernment/NSDI

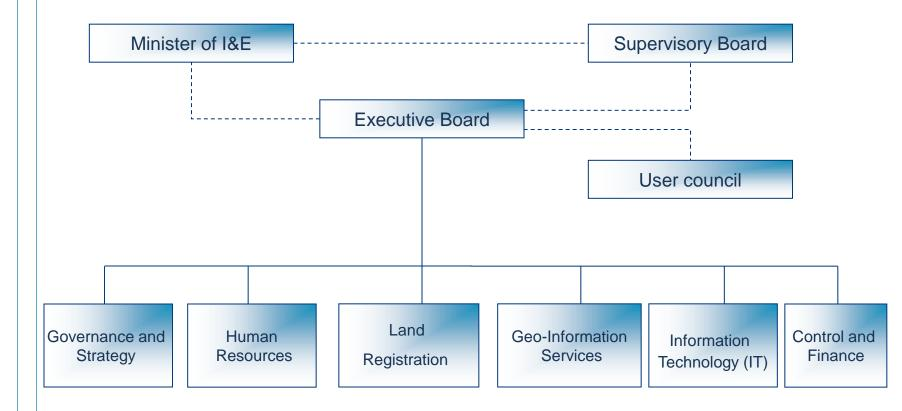


National Geodetic Reference Network

Mijn Kadaster



Kadaster organisation



11 May 2016, ANCPI, Romania

Staff

- Number of employees 1632 (fte)
- 72% male and 28% female
- Average age: 52 years
- 34% female in management functions









Legal certainty: some figures

2014

- Deeds (in numbers)
- Mortgage documents (in numbers)
- Survey requests (in numbers)
- Ships (deeds, in numbers)
- Airplanes (deeds, in numbers)

348.200 284.800 64.700 618 18



Kadaster as information provider

- Information products in 2014:
 - 20,300,000 products My Kadaster
 - 1,800,000 products Internet
 - 126,000 products Kadaster-on-line for citizens
 - 560,000 products KLIC

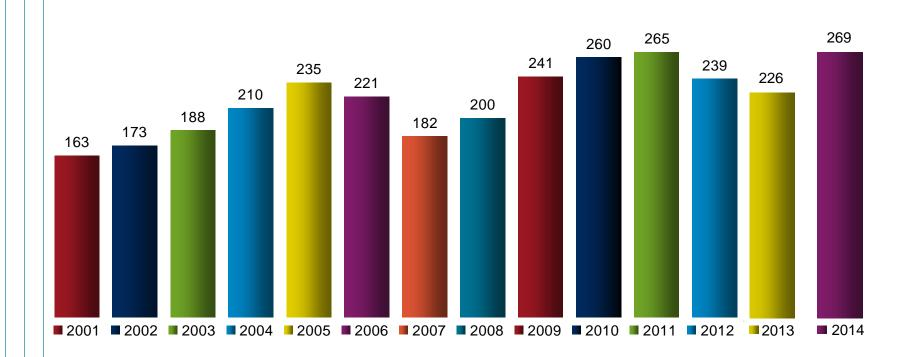


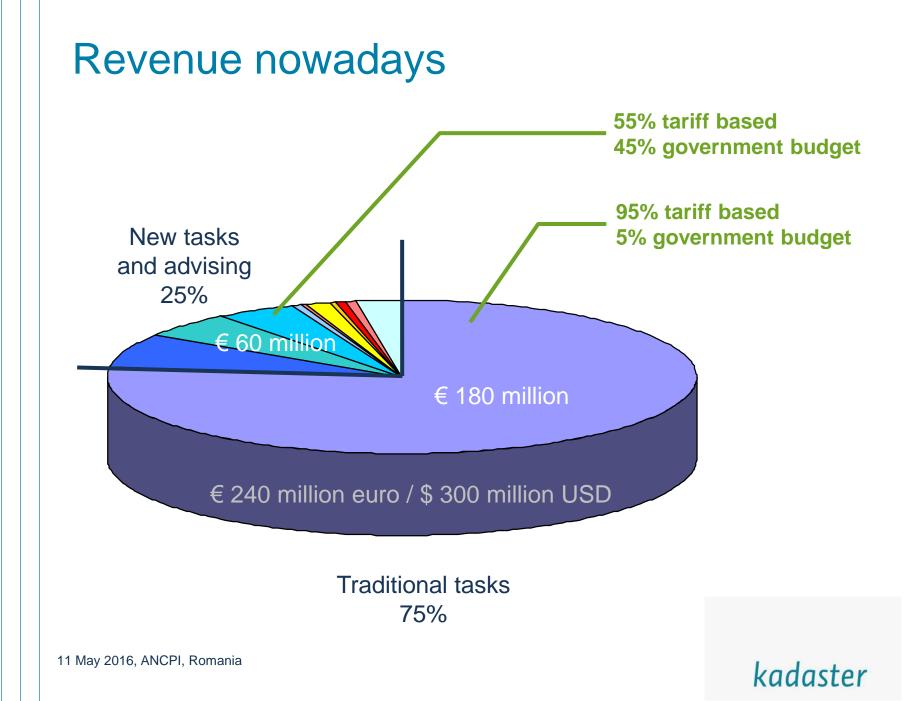
Postal codes lying under sea level. Totally there are 3.058.102 constructions with a common value of more than € 711 billion.

11 May 2016, ANCPI, Romania

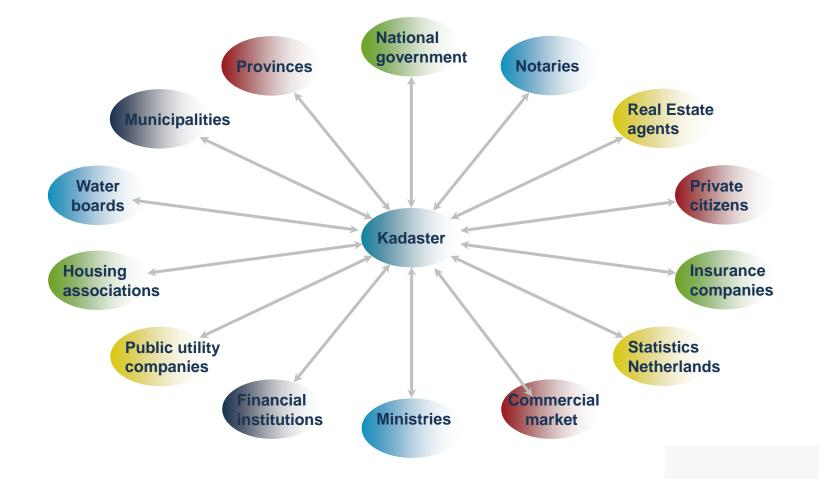


Turnover in million €





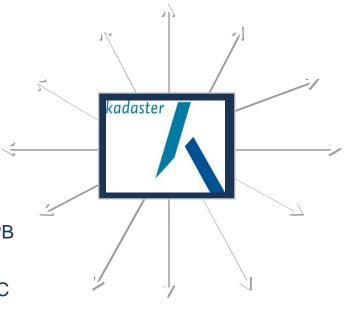
Our customers



11 May 2016, ANCPI, Romania

Kadaster information hub in eGovernment

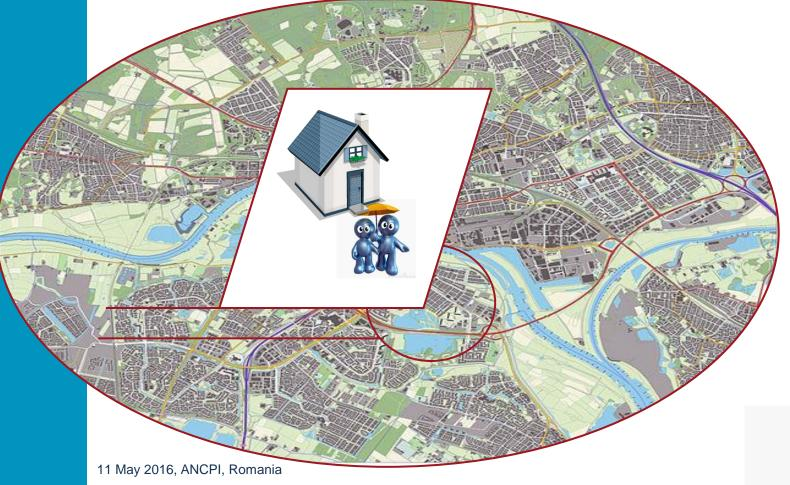
- Key register cadastre вкк
- Key register topography BRT
- Distributor Public restrictions WKPB
- Distributor Cables & Pipelines KLIC
- Distributor Building and address information вад
- Distributor Planning/zoning information
- Distributor Valuation information (2014) woz
- Distributor Large scale base map (2015) вст





Kadaster information hub in eGovernment

Customers just like to know 'everything'...



Kadaster information hub in eGovernment **Energy label C** Bought in 1998, price € 230.000 Arnhem C 4231 Current value € 285.000 320 m2 **Domestic use** Long Lease 1923 Mr. John Jansen Born 15-05-1956 Ci Development plan **Mortgage ING Bank** € 220.000 Monument Height 6m above sea level 11 May 2016, ANCPI, Romania kadaster Address: **Public judicial restrictions** Stationsweg 15d

Kadaster information hub in eGovernment

PDOK Publieke Dienstverlening op de Kaart



What is PDOK and how to access PDOK?

PDOK enables users to access digital geographical data via official PDOK webservices.

More than thirty web services (aimed at digital mapping) are available to the general public, private companies, organisations and the public sector.

The use of PDOK is for free. This website explains how to use PDOK products and services.

PDOK Viewer



a a maturata a DDOK a a muja a a

National Georegister





with the a DDOK Keast Wissed

News

- > 22.04.2013 PDOK Kaart also available with aerial photographs background
- > 16.04.2013 User statistics March 2013 available
- > 04.04.2013 PDOK-background aerial photographs available

Announcements

- > Modifications and Updates PDOK (22.04.2013)
- > Modifications and Updates



www.pdok.nl

•	<u>I am a manager</u>



English

search



I am a Geo-ICT



Downloads

Statistics

Information products

- Online access to the land registration and mortgages
- Digital Cadastral map with parcel boundaries
- Semi-finished products for data linking with external clients
- Tailor-made products created for external clients



11 May 2016, ANCPI, Romania



Communication with our customers

Communication with customers via: customer services, direct mail, website, social media magazine and e-Newsletter

Consultation with customers through:

- User Council
- Umbrella organisations
- Regional consultations
- Account managers
- Customer surveys



International activities

- Consultancy and cooperation
- In partnership with the World Bank, EU, MCC/MCA, UN
- Integration of geographical structures (Eulis / Inspire)
- Together with Twente University responsible for the School for Land Administration Studies (ITC).
- Share knowledge with organisations such as the World Bank and the Federation International de Geomètres (FIG).



Vision Kadaster

- One shop for both property and geographical information
- Internationally innovative and trendsetting
- Flexible, customer care:



- Streamlined processes
- Lean management structure
- Central management structure
- Low costs, high quality



Cooparation Romania – the Netherlands

- Implementation of the Cadastre and Real Property Rights Registration
 System in Romania Phase 2 (2006 / 2007) EU Twinning Light 2006-2007
- Implementation of the Cadastre and Real Property Rights Registration System in Romania - Phase 3 (2007 / 2008), R0 2006/IB/OT-01
- Support for Monitoring of the Real Estate Market of Romania (2007 / 2008)
- Possibilities for improving Legal Security in Immovable Property and applying Land Consolidation in the Rural Area of Romania, Project nr. RO 15116 (2007 – 2008)
- Standardisation and harmonization of spatial data and information (2009 2010)
- Better agricultural conditions by improving land management Improvement of agricultural production in Romania by improvement of land administration, land consolidation and more efficient farms in Romania. (2011 – 2012)
- Romania Land Consolidation Feasibility Study (2013-2014)

11 May 2016, ANCPI, Romania

Thank you

ALLAN

111111