

BIM FOR SURVEYORS

Helsinki Finland Sunday 28 May 2017

Building Information Modelling for Urban Land Administration

Dr Mohsen Kalantari

Associate Director, Centre for Spatial Data Infrastructure and Land Administration The University of Melbourne









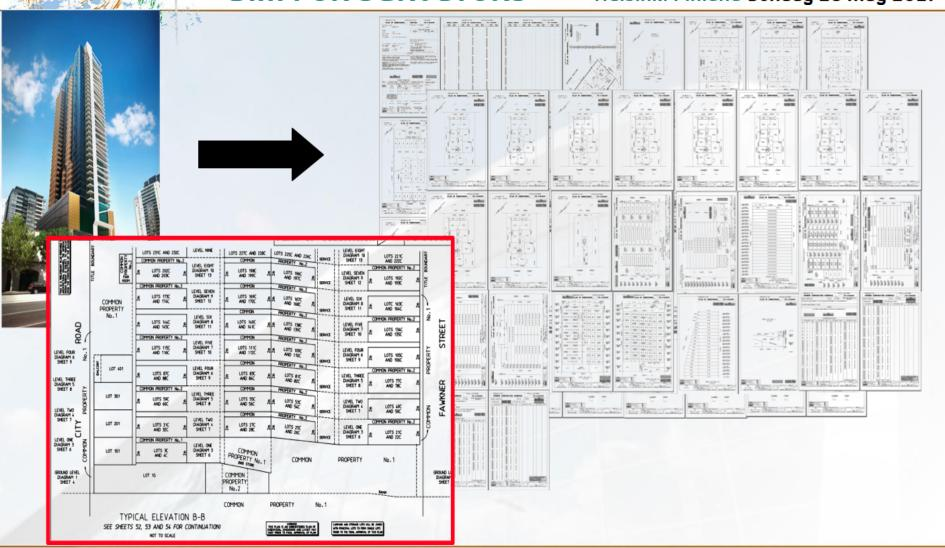








BIM FOR SURVEYORS











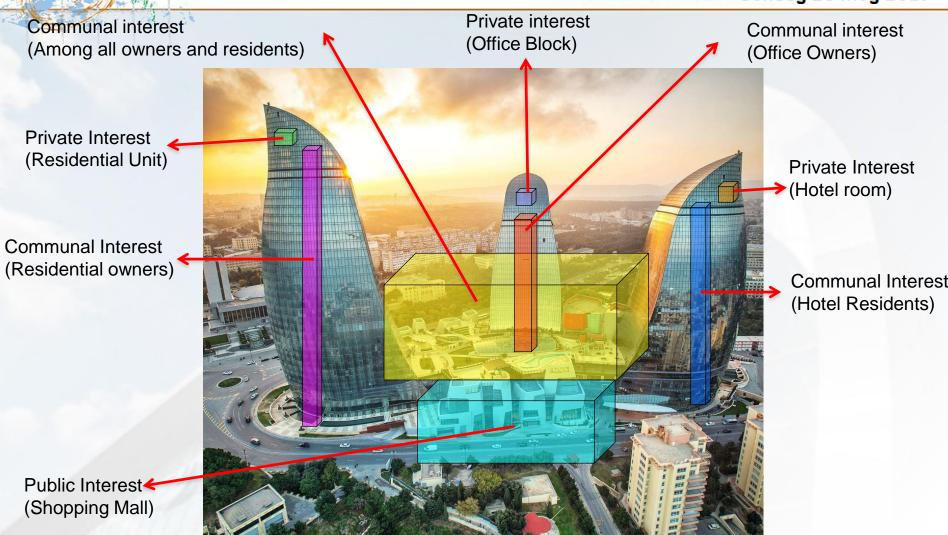






BIM FOR SURVEYORS

Helsinki Finland Sunday 28 May 2017














Flame Towers in Azerbaijan



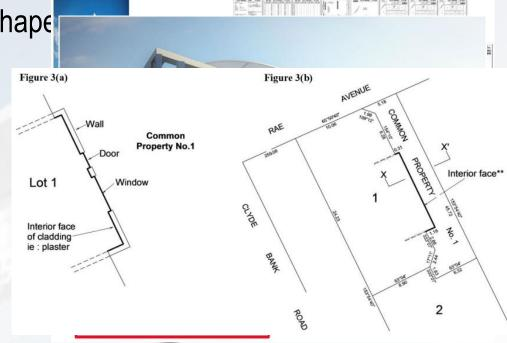
BIM FOR SURVEYORS

Helsinki Finland Sunday 28 May 2017

Ineffective representation of properties
with irregular and interweaving shape

Multiple pages of 2D diagrams

- Ineffective representation of properties encompassing parts of several levels
- Inadequate understanding of physical boundaries for non-technical people



















BIM FOR SURVEYORS

- Current BIM models only include highly detailed information about physical structures.
- However, there is no subdivision (legal) information in these models.












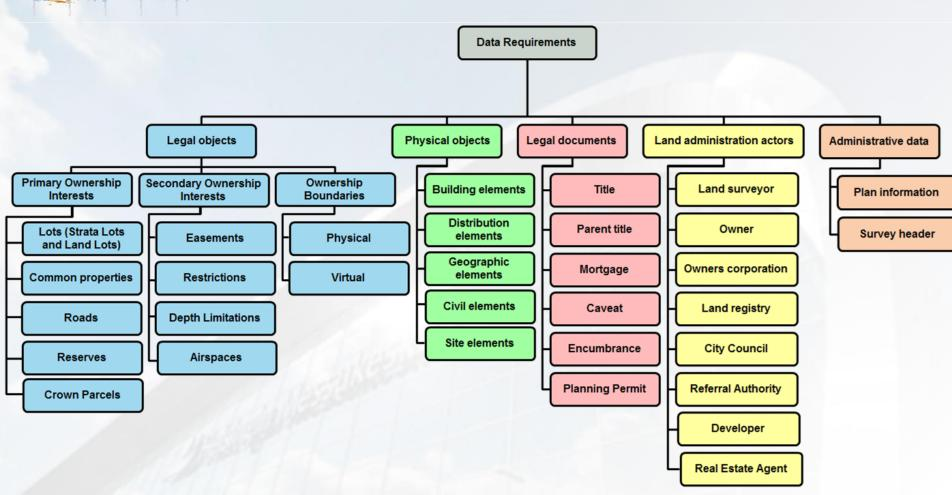






BIM FOR SURVEYORS

Helsinki Finland Sunday 28 May 2017














Data Requirements In Urban LA

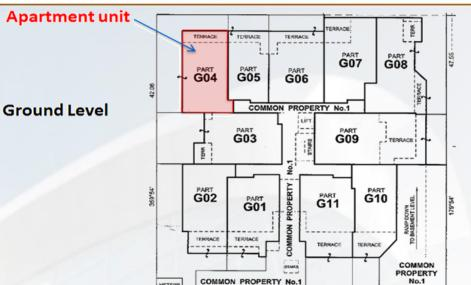


BIM FOR SURVEYORS

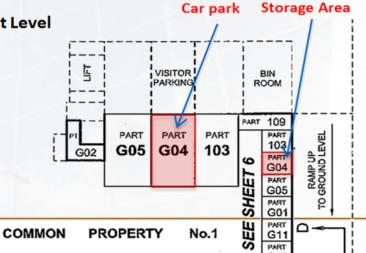
Helsinki Finland Sunday 28 May 2017

Primary ownership interests

- Lots
 - Strata Lots
 - Main part
 - Accessory parts
 - Carpark
 - Storage area
 - Land Lots
 - Undeveloped piece of land


















Source: Reeds Consulting, Melbourne

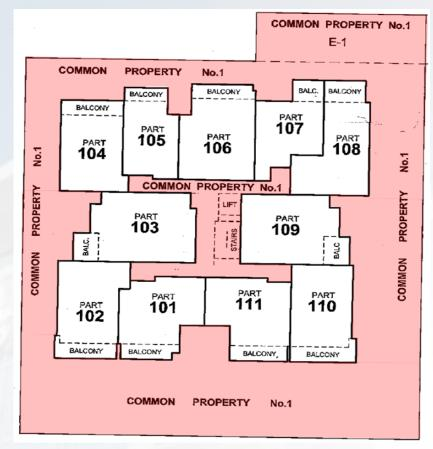


BIM FOR SURVEYORS

Helsinki Finland Sunday 28 May 2017

Primary ownership interests

- Common Properties
 - Common ownership spaces
 - Corridors
 - Lobbies
 - Lifts
 - Stairs
 - Physical structures
 - Walls defining boundaries
 - Floor and ceiling slabs
 - Columns
 - Internal service ducts
 - Conduits
 - Pipe shafts
 - Electricity consumer mains cables



Source: Reeds Consulting, Melbourne



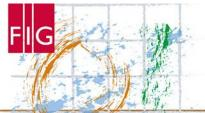




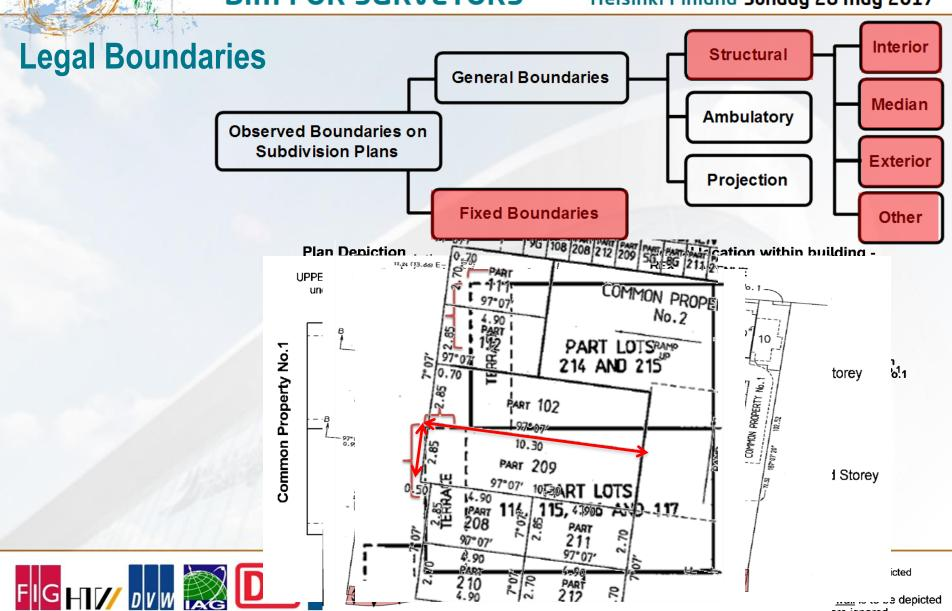








BIM FOR SURVEYORS






FIG WORKING WEEK 2017 **BIM FOR SURVEYORS**

Helsinki Finland Sunday 28 May 2017

Physical Objects

- **Architectural Elements**
 - walls, windows, doors, and columns: vertical boundaries
 - ceilings and floors: horizontal boundaries
 - Part of common property
- Service (Distribution) Elements
 - Ducts, conduits, pipe shafts, and electricity cables: Part of common property
 - drainage, water supply and other services: Part of easements
- Geographic and Civil Elements
 - Roads
 - Rivers: Ambulatory boundaries
- Site Elements
 - Surface of land, on which the building is developed
 - Can represent parcels like Land lots, reserves, crown parcels
















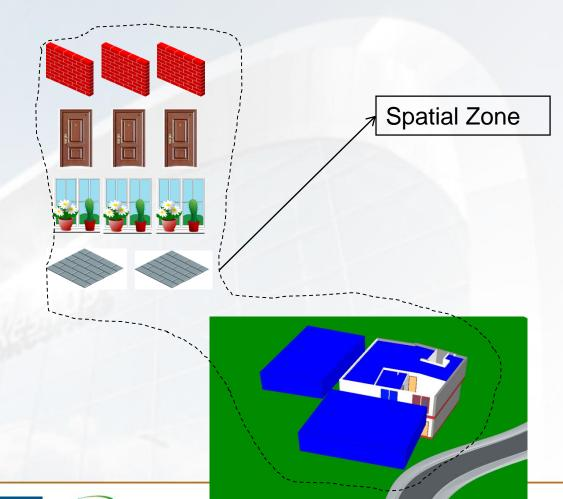
BIM FOR SURVEYORS

Helsinki Finland Sunday 28 May 2017

Concept of Spatial Zone in BIM

Composition of a Set of:

- Visible Objects
 - Walls
 - Doors
 - Windows
 - Ceilings
- Non-visible Objects
 - Spaces inside buildings
 - Spaces outside buildings





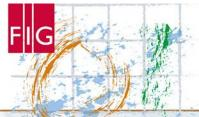




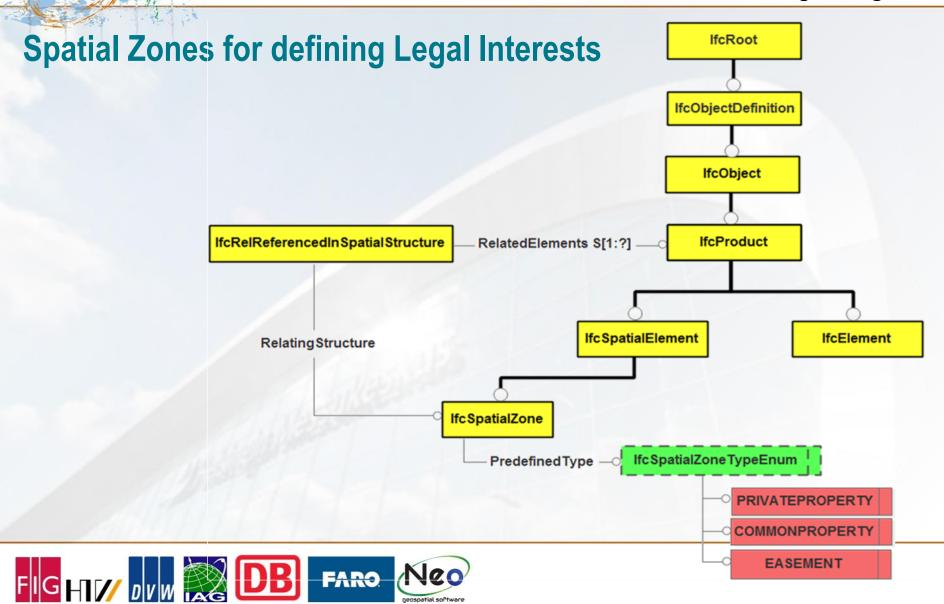









BIM FOR SURVEYORS

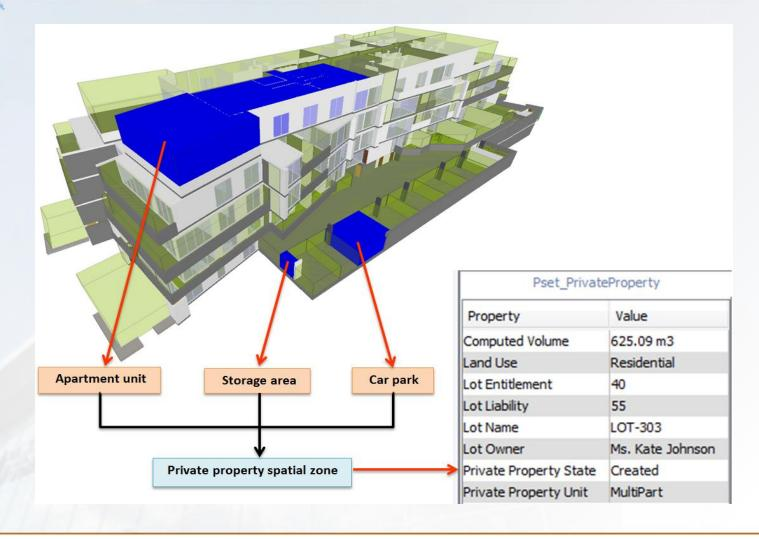




BIM FOR SURVEYORS

Helsinki Finland Sunday 28 May 2017

Lot





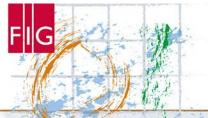








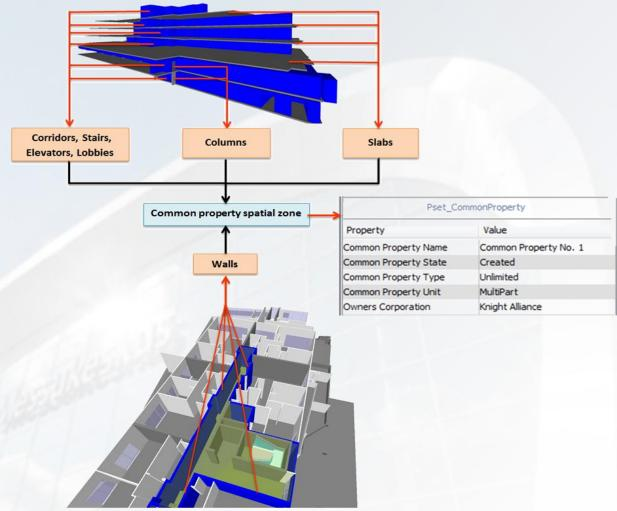




BIM FOR SURVEYORS

Helsinki Finland Sunday 28 May 2017

Common Property














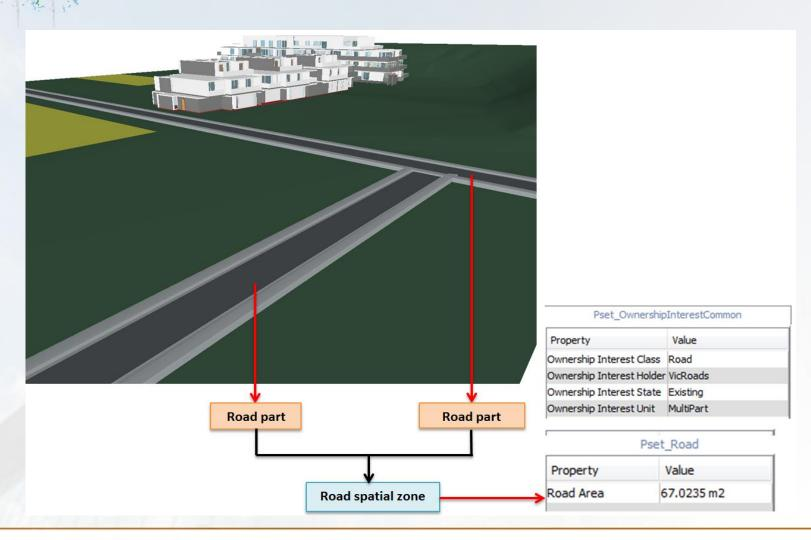




BIM FOR SURVEYORS

Helsinki Finland Sunday 28 May 2017

Road














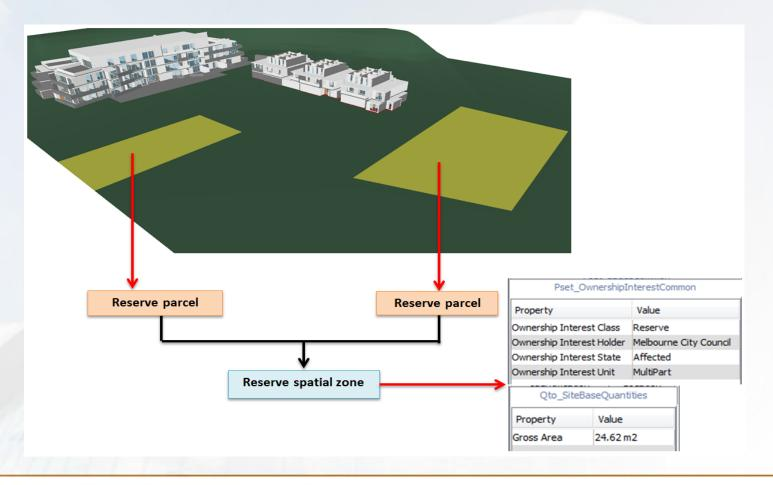




BIM FOR SURVEYORS

Helsinki Finland Sunday 28 May 2017

Reserve














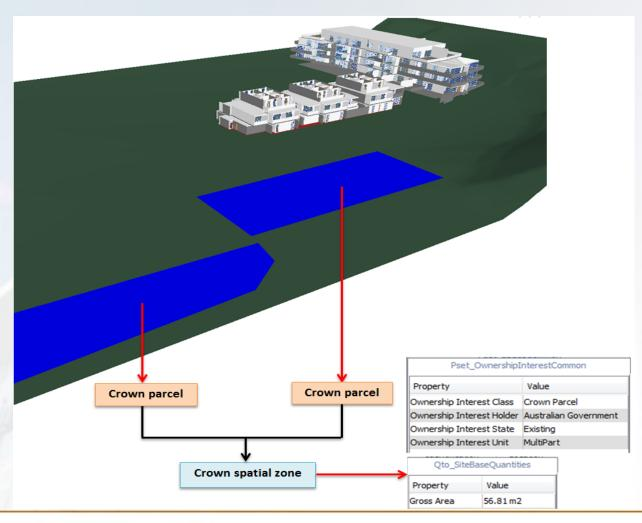




BIM FOR SURVEYORS

Helsinki Finland Sunday 28 May 2017

Crown Parcel














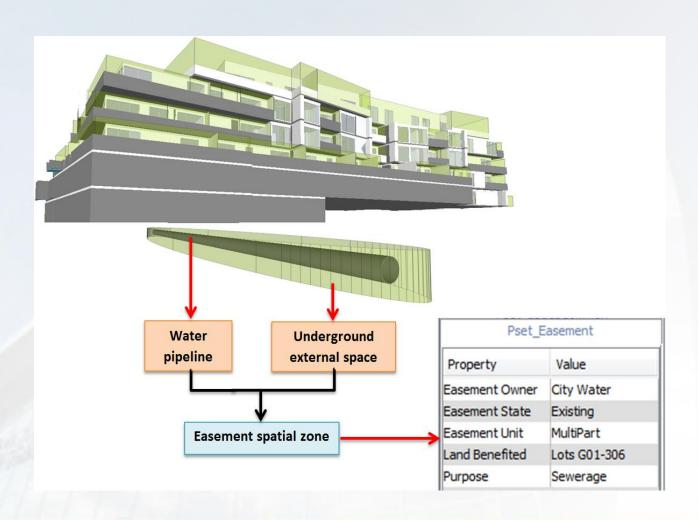




BIM FOR SURVEYORS

Helsinki Finland Sunday 28 May 2017

Easement












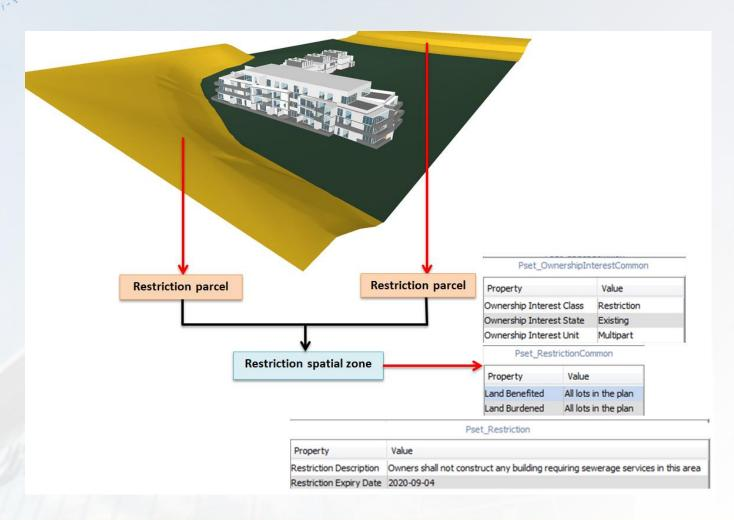




BIM FOR SURVEYORS

Helsinki Finland Sunday 28 May 2017

Restriction














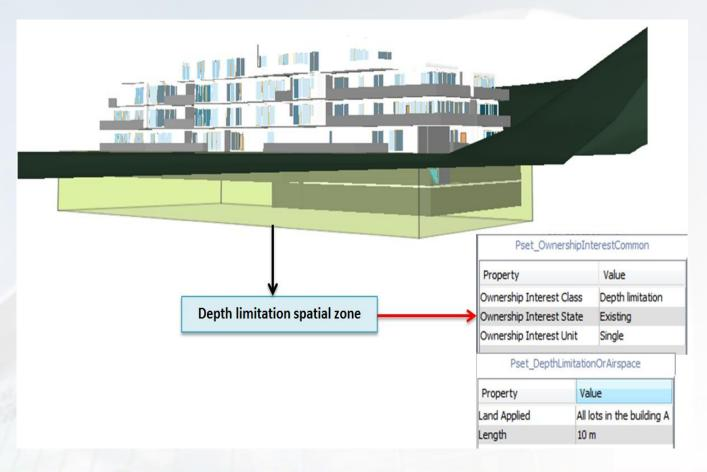




BIM FOR SURVEYORS

Helsinki Finland Sunday 28 May 2017

Depth Limitation










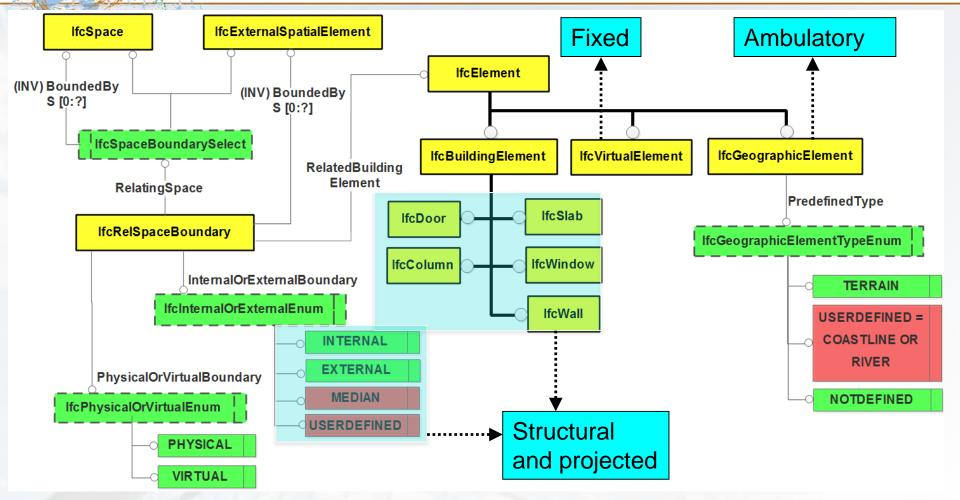








BIM FOR SURVEYORS








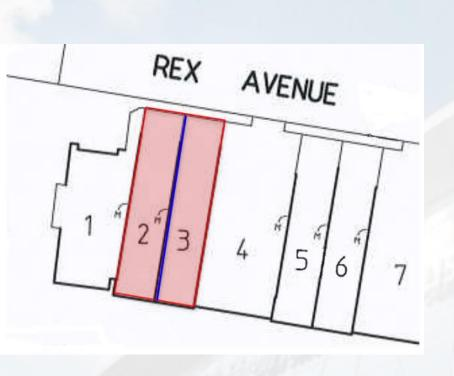


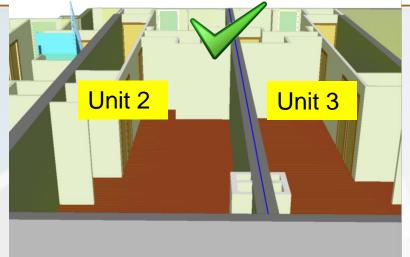


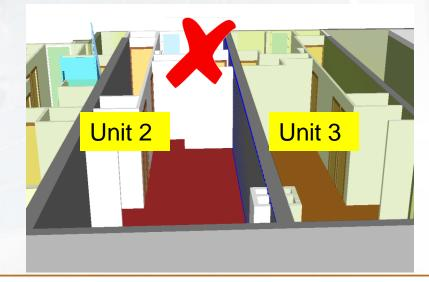




BIM FOR SURVEYORS












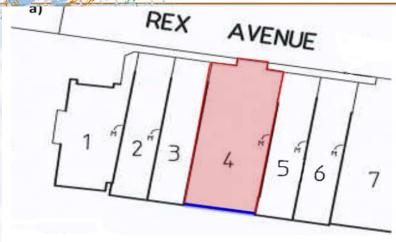


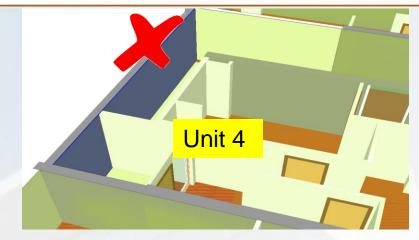


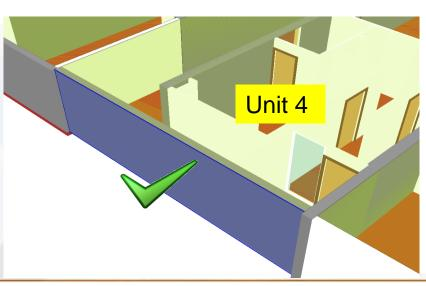


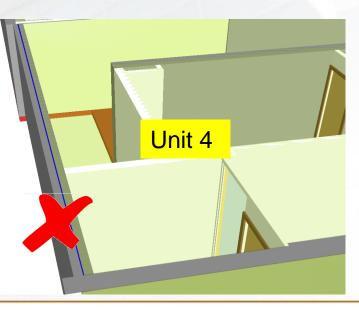


BIM FOR SURVEYORS









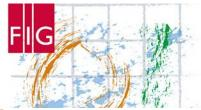




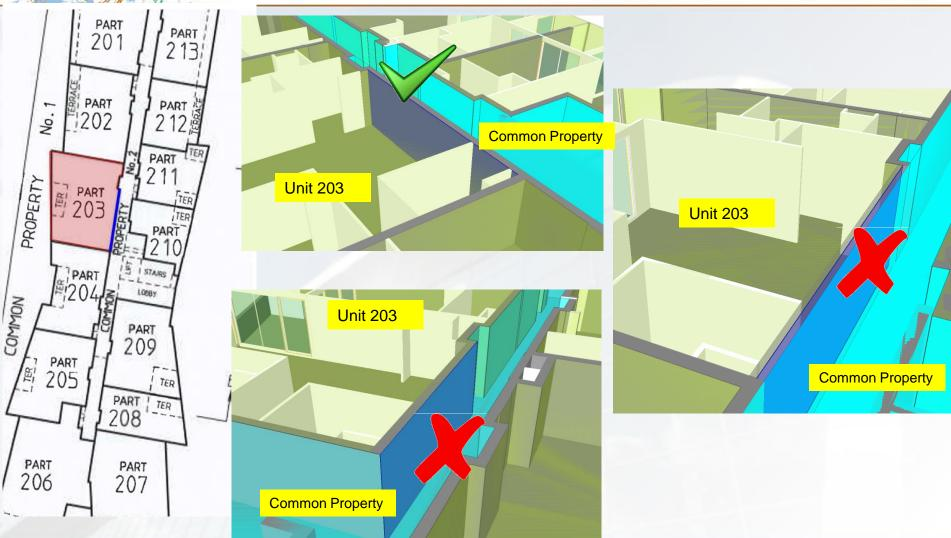








BIM FOR SURVEYORS








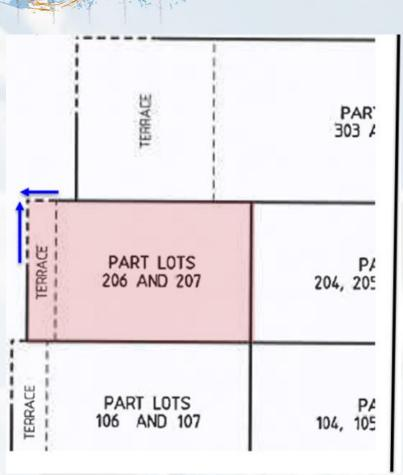


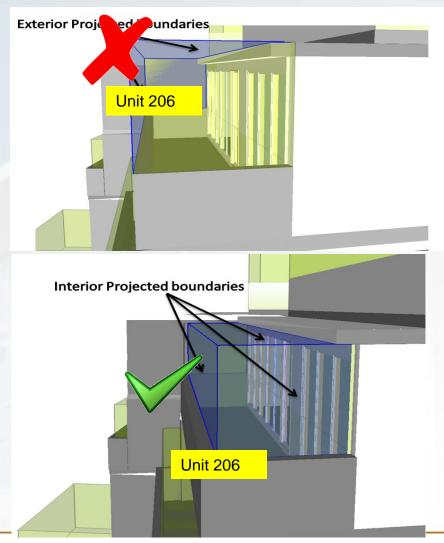






BIM FOR SURVEYORS











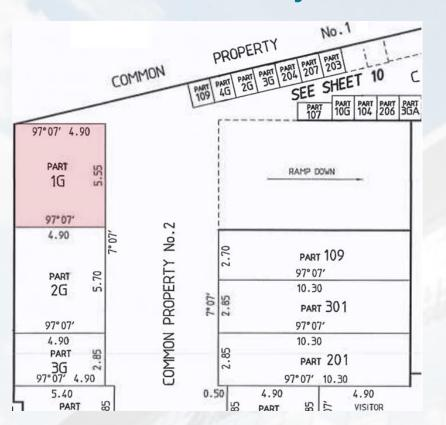


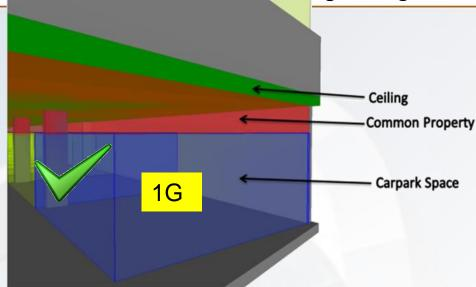


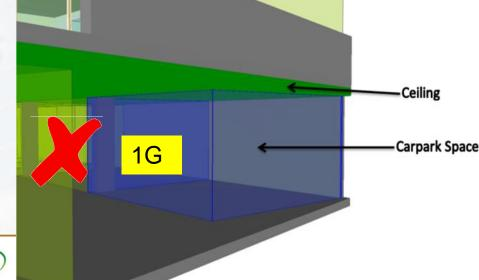


BIM FOR SURVEYORS Helsinki Finland Sunday 28 May 2017

Location of boundary: Where?




















BIM FOR SURVEYORS

Helsinki Finland Sunday 28 May 2017

- Over the last decade, significant developments in graphics of computers in terms of rendering 3D models.
- 3D models of buildings and other urban infrastructures have proliferated in different formats and levels of details
















New Opportunity For LA



BIM FOR SURVEYORS













