Real Property Transactions:

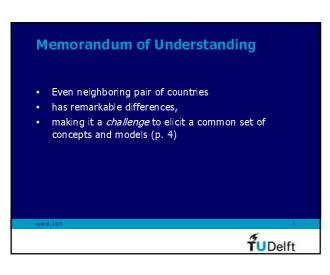


COST-Action G9: Modelling Real Property Transactions


- facilitated by COST-Office (ESF, earlier EC)
 - travel and subsistence of meetings
 - publications
- bringing together researcher in a field
- no compensation for invested time
- start 2001; 2003 `lost year'
- http://cost.cordis.lu/src/action_detail.cfm?action=g9

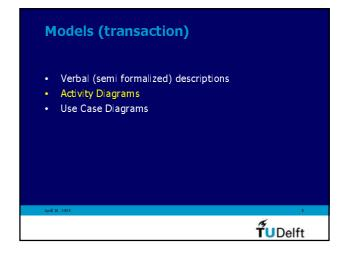
TUDelft

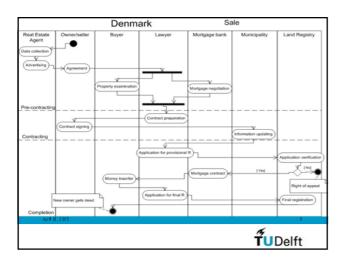
Memorandum of Understanding **COST-Action G9: Modelling Real Property Transactions** Improve transparency of real property markets participants: A, DK, SF, D, H, LV, NL, SLO, S, UK; E, GR Provide a stronger basis for reduction of costs of real MC-meetings (7 + 2) property transactions • 3 Working Groups (4 + 2) since 2004 • by Law and Models Preparing a set of models of real property transactions Cadastral Science (correct, formalized and complete) • Economy Assessing economic efficiency of these transactions • Short Term Scientific Missions (\pm 10 + 4) • http://costg9.plan.aau.dk • models also for education and (re-)engineering **TU**Delft **T**UDelft

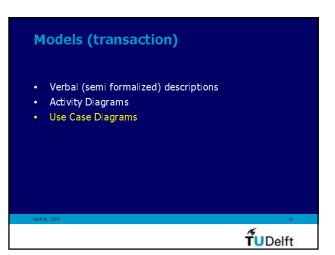


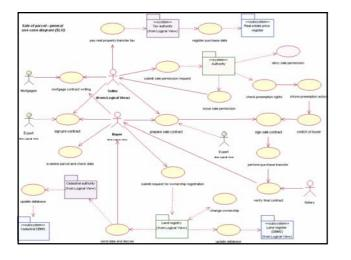
<section-header><section-header><section-header><section-header><section-header><section-header><section-header><text>

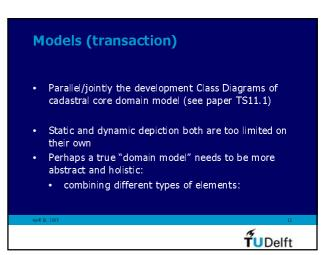


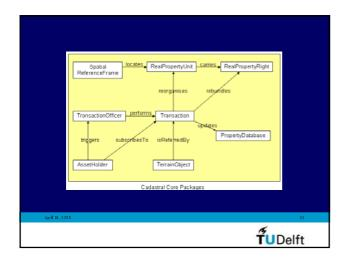


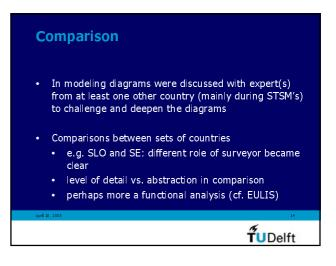


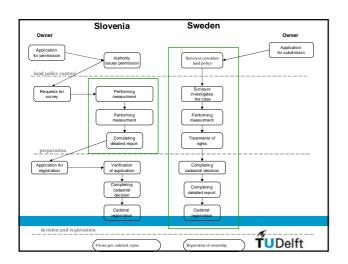


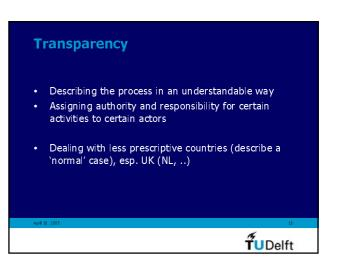












Transparency

- Going behind the `cadastral system':
- What objective(s) are meant to be met ?
 - reorganize rights in plot for parties
 - without compromising rights of others
 - complying spatial, environmental, agricultural laws
 - maintaining clarity in registration system
- Partly explicit and party implied, differences between countries, esp. regarding 3rd one

TUDelft

