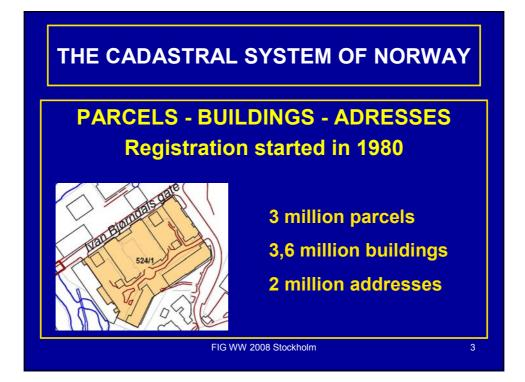
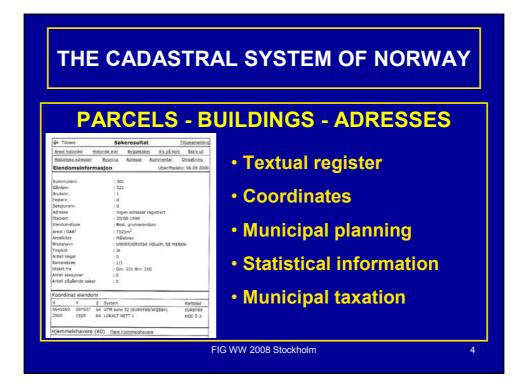
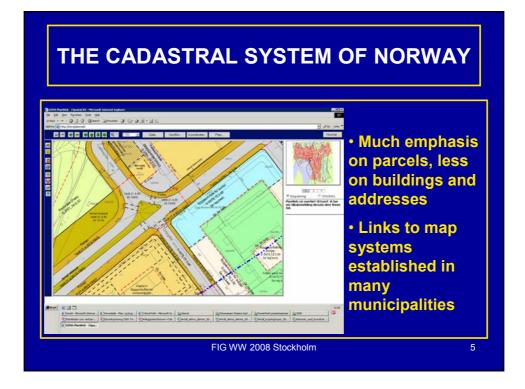


## <section-header><section-header><section-header><section-header><list-item><list-item><list-item><list-item><list-item><list-item><list-item><list-item><list-item><list-item><list-item><list-item>




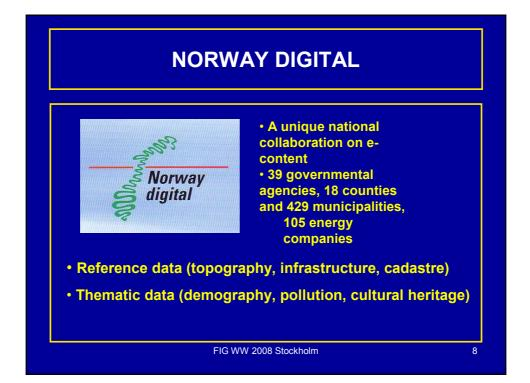






## THE CADASTRAL SYSTEM OF NORWAY





## **CADASTRAL LAW**

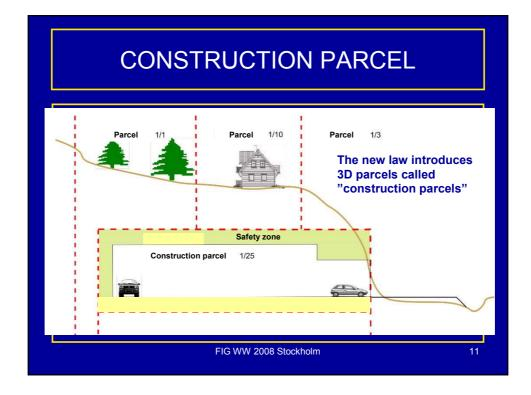
New Law on the Cadastre

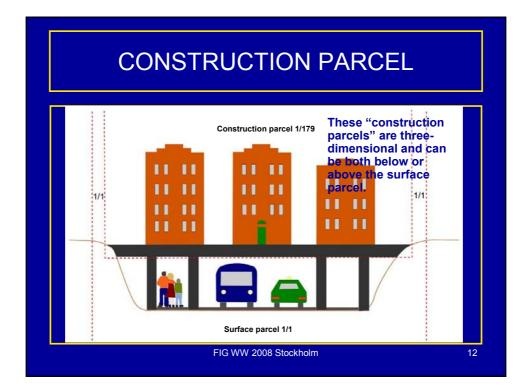
- A new law to replace The Subdivision Act has been in the making since 1998. It was approved by the Parliament in 2007, but the law will not be enacted before March 2009
- A few paragraphs was enacted in 2007 to enable the introduction of the cadastral system in the municipalities

FIG WW 2008 Stockholm

9





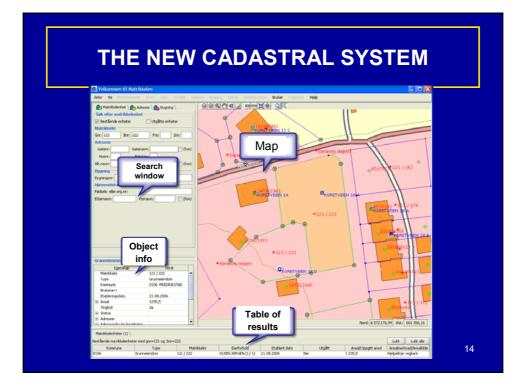




- A central cadastral database with a corresponding digital cadastral map was introduced in November 2007.
- After a pilot phase involving 14 municipalities, about half of Norways 430 municipalities have been converted to the new system.
- If the schedule holds, the last municipality will be converted in February 2009.

FIG WW 2008 Stockholm

13





## NEW CADASTRAL SYSTEM



