

The Role of the Land Surveyor in Land Acquisition and Compensation – A Case Study of the Tarkwa Mining Communities, Ghana

Presented by

Naa Dedei Tagoe University of Mines and Technology, Ghana







Date: Monday, May 7, 2012





Presentation Outline

- Introduction
- The Study Area
- · Legislative Framework for Mining in Ghana
- Crop Compensation Procedure of AngloGold Ashanti Iduapriem Ltd
- The Role of the Land Surveyor in Crop Compensation Process
- Conclusions and Recommendations

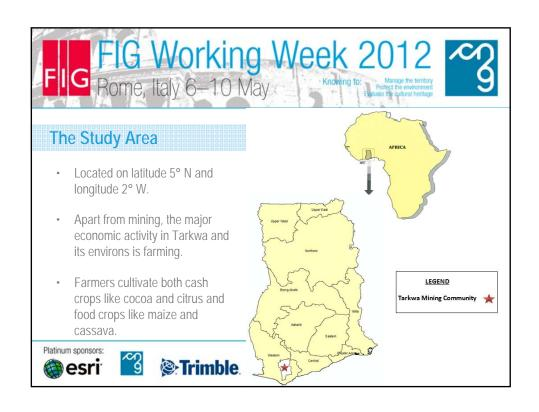


















Legislative Framework for Mining in Ghana

Minerals and Mining Act

- The Act makes it clear that the amount of compensation payable shall be determined by agreement between the parties (affected farmers, representative of the affected famer, mining company and local traditional and political leaders).
- The Act requires the owner of a mining lease, in the presence of the owner or lawful occupier and an officer of the Government agency responsible for land valuation carry out a survey of the crops and produce a crop identification map for the compensation process.

Platinum sponsors:







Legislative Framework for Mining in Ghana

Constitution of Ghana

 The Constitution of Ghana guarantees prompt payment of fair and adequate compensation in events of compulsory land acquisition.

Platinum sponsors:



Trimble





Crop Compensation at AngloGold Ashanti Iduapriem Ltd

- · Main Indicators for compensation are:
 - Crop rate and Crop Assessment method
- Crop rates are determined and reviewed annually or as and when needed by the Crop Compensation Committee.
- The Compensation Committee negotiates crops rates to reflect:
 - Biological and chemical factors including: maturity of the crop, state of the farm and life expectancy of the asset (e.g. matured crops, seedlings).
 - Current markets prices
 - Cost of production

Platinum sponsors:









Crop Compensation at AngloGold Ashanti Iduapriem Ltd

- There are two main types of crop assessment methods:
 - Head Count Method/Tree Counting Method
 - Acreage Method
- In most cases, farmers as well as the mining companies prefer the Acreage method.

Platinum sponsors:

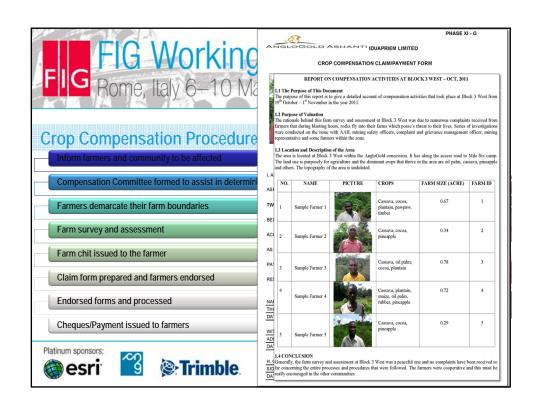



Trimble.













The Role of The Land Surveyor in Crop Compensation

- The role of Land Surveyors in crop compensation include:
 - Accurately survey the farm
 - Plot the farm polygon
 - Generate an undisputable farm map (crop identification map)
 - Assist locate farms on the ground and translate that unto the concession map











The Role of The Land Surveyor in Crop Compensation

- Activities of Land Surveyors that usually threatens the compensation activities particularly in the mining industry are:
 - Conniving with community members to farm ahead in areas planned for future explorations,
 - Falsifying the results of their surveys with regard to the area of the farms or the numbers of counted crop-trees,
 - Crucially, some Land Surveyors do not have an understanding of local customs and nuances.

Platinum sponsors:



Trimble.





The Role of The Land Surveyor - Mitigation Plan

- In Ghana, the survey profession is governed by the Ghana Institution of Surveyors (GhIS). The Institution can mainly monitor the affairs of its members; hence the various mining companies have a duty to hire the services of a qualified Land Surveyors.
- The Institution ensures the organization of an annual Continuing Professional development (CPD) program for its members. This ensures that Land Surveyors work with utmost professionalism, accuracy and clarity.











Conclusions and Recommendations

- In AngloGold Ashanti Iduapriem Limited, farmers are compensated an appropriate amount of cash for destruction of their crops. Crops compensation rates are calculated to reflect current markets prices, cost of production, maturity of the crop, state of the farm and life expectancy of the asset.
- The GhIS as part of their working visits to the mining companies, they should also encourage the mining companies to employ qualified Land Surveyors.
- Land Surveyors are entreated to work with utmost professionalism, accuracy and clarity.

Platinum sponsors:





Trimble.



