www.ngs.noaa.gov



Height Modernization in the U.S.: Implementing a Vertical Datum Referenced to a Gravimetric Geoid Model

Renee Shields National Geodetic Survey, U.S.A.



FIG WORKING WEEK 2012

May 6-10 2012 Bome, Italy

NOAA's National Geodetic Survey Positioning America for the Future

www.ngs.noaa.gov

National Geodetic Survey Mission

- Define, maintain, provide access to National Spatial Reference System (NSRS)
- Essentially the same Mission for over 200 years
- Historically datum definition includes realization of the datum, i.e. the passive control used to access it
- Historically maintaining the datum has meant re-establishing marks when they were destroyed



May 6-10, 2012

FIG International Working Week 2012 - TS04B

www.ngs.noaa.gov

National Geodetic Survey Mission

• Today NGS provides access through geodetic control: passive (survey disks) and active (CORS)



- Other federal mapping agencies use the NSRS for cadastral, topographic, floodplain, and other mapping applications NGS does not do the mapping
- NGS incorporates geodetic data from outside NGS into the NSRS
 - from other federal agencies
 - from the surveying community at large

May 6-10, 2012

FIG International Working Week 2012 -

3

NOAA's National Geodetic Survey Positioning America for the Future

www.ngs.noaa.gov

National Geodetic Survey Mission

- What's changed? [horizontal]
 - Defined through active control CORS
 - Maintained by computing and modeling velocities
- What's the same? [vertical]
 - Many users still access NSRS with passive control
 - Leveling still provides the most accurate heights –
 GNSS alone can't do the job
- What does this mean?
 - Dwindling resources make it difficult for NGS to maintain NSRS, particularly the vertical


May 6-10, 2012

FIG International Working Week 2012 -TS04B

www.ngs.noaa.gov

NGS' Height Modernization Program

- User driven Congressional support
- Goal: Improve access to vertical control
- Method: Refine geoid height model to fit NAVD 88 so GNSS could be used
- Program Focus
 - Infrastructure: GPS on bench marks
 - Guidelines, models, tools: specifications for GNSS surveys, geoid and velocity models
 - Education, capacity building





May 6-10, 2012

FIG International Working Week 2012 -

5

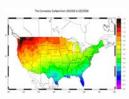
NOAA's National Geodetic Survey Positioning America for the Future

www.ngs.noaa.gov

Problems with this Approach

- Dependence on passive control
 - Susceptible to movement, destruction
 - Requires major resources to maintain
- Error apparent in network
 - Inherent error at continental scale
 - Using GNSS to survey larger areas reveals distortions not apparent before
 - Expectations are greater desire is for fast and accurate heights using GNSS






May 6-10, 2012

FIG International Working Week 2012 -

www.ngs.noaa.gov

NGS Ten-year Plan and Height Modernization

- Science
 - Redefining the datums
 - Improving the geoid model
 - GRAV-D: Gravity for the Redefinition of the American Vertical Datum
- Program
 - Transition
 - Implementation



May 6-10, 2012

FIG International Working Week 2012 -

7

NOAA's National Geodetic Survey Positioning America for the Future

www.ngs.noaa.gov

Height Modernization Strategic Plan

- Improve access to NAVD 88 today
 - Identify areas of immediate critical need
 - Build infrastructure that will help access today,
 and support access in the future
- Prepare for transition to new vertical datum
 - Models, tools, guidelines, specifications
 - Education, outreach, capacity building

May 6-10, 2012

FIG International Working Week 2012 -

www.ngs.noaa.gov

Goal 1: NGS Understands User Capability to Get 2 cm Heights

• NAVD 88 today

- Review data holdings: density of CORS, passive control, ties to tide gages, gravity data
- Consider conditions: topography, dynamic processes, population, tree cover and extreme weather
- Evaluate guidelines, models, tools
- Gravimetric geoid-based datum tomorrow
 - Define infrastructure needed to achieve 2 cm heights reference to new datum
 - Identify guidelines, models, tools that will need to be updated

May 6-10, 2012

FIG International Working Week 2012 TS04B 9

NOAA's National Geodetic Survey Positioning America for the Future

www.ngs.noaa.gov

Goal 2: Strategically Address Gaps Goal 3: Maintain Access to Vertical Datum

- NAVD 88 today
 - Recommend actions to address gaps/weaknesses in infrastructure – surveys, pilot projects, velocity models
 - Special attention to dynamic regions
 - Modify delivery of control: modify accuracies or expire outdated control
 - Support local communities' capacity to validate/maintain vertical control: guidelines, tools
- Gravimetric geoid-based datum tomorrow
 - Actions done today will support transition to new datum

May 6-10, 2012

FIG International Working Week 2012 -

www.ngs.noaa.go

Goal 4: Education, Capacity Building



- Publications: technical journals, web site
- Training: workshops, webinars, conferences
- Capacity building: hands-on surveying and processing workshops
- Opportunities for collaboration: pilot and research survey projects
- Research grants: to test and develop guidelines, models, and tools
- Outreach: traditional and non-traditional user community



May 6-10, 2012

FIG International Working Week 2012 - TS04B

11

NOAA's National Geodetic Survey Positioning America for the Future

www.ngs.noaa.gov

Height Modernization will succeed if:

- NGS works with user community, federal and local agencies, universities
- Activities are multi-faceted, e.g. surveys
 - ... address gaps
 - . . . test guidelines
 - ... provide opportunities to maintain core capabilities in NGS and train user community
- Activities are prioritized
 - Areas of critical need
 - Support access to NAVD 88 now **plus** transition to new datum

May 6-10, 2012

FIG International Working Week 2012 -

