

Making cities wiser – Crowdsourcing for better decision

Anna Broberg, 31.5.2017

ONLY FEW PEOPLE PARTICIPATE

MEETINGS CONCENTRATE ON RESISTING CHANGES

TIMING OF PARTICIPATION IS TOO LATE

NON-INFLUENTIAL PARTICIPATION

THE DATA REMAINS INVISIBLE DEMANDING PROCESSES TO ORGANIZE Instead of using the old set of tools, we need new tools – new digital tools to complete and improve the current toolbox used in effective citizen enagement.



Environments and spaces

1 1/10

More B B Q B R Q

GALETY

How to make them livable and flourishing?

con ma

FRE

Cockt €5. Pin €4

Crowdsource feedback and create goodquality data with the wisdom of crowds



Grasp the wisdom of crowds with Maptionnaire

Design your platform with Maptionnaire custom survey builder in a Collect data cloud online digitally through Maptionnaire with phones, laptops and tablets



BEST CASES FROM HERE AND THERE

Co-designing new service blocks in Suurpelto, Espoo

Design your own Suurpelto

Suurpelto is developing constantly and in the future it will be home to altogether 17 000 inhabitants. The development plan for Suurpelto including the areas allocated for services are displayed on the map.

Please share your insight on how you would like to see Suurpelto develop in the future. Where would you place new services? Is there anything that needs improvement?

You are able to hide the development plan by clicking in the upper right corner menu.

> A place needing improvement Mark a place that you think needs improvement

A new route or connection Draw a missing or underused route on the map

Food related services Mark a place on the map where you would locate food related services or businesses

KESKUSPUIBTO

Exercise and wellbeing related services Mark a place on the map where you would locate Exercise and wellbeing related services or businesses

A new public service Mark a place on the map where you would locate a new public service



Suurpelto will be packed with activities in the future. Please help us define them. Would you like to...



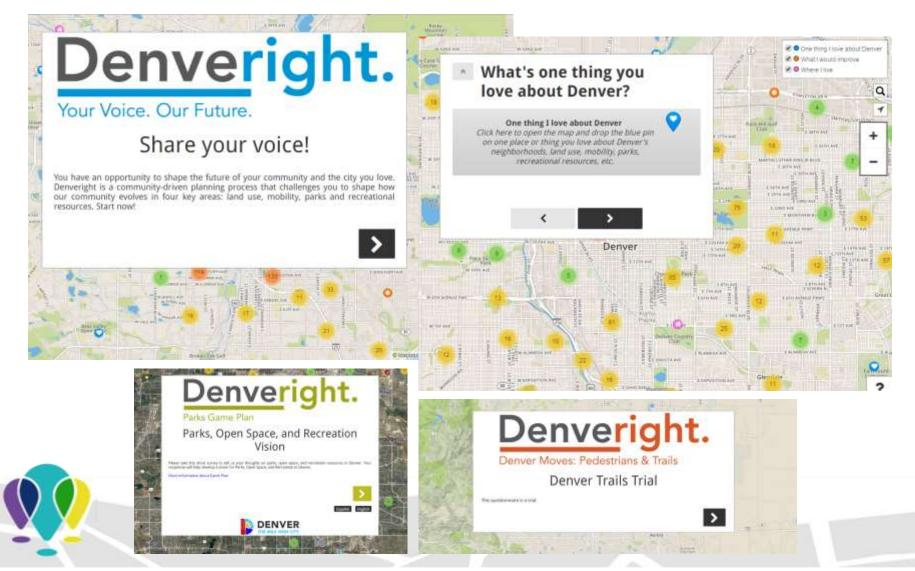
Open dialogue of public spaces in Värta Hamn, Stockholm



Representing future scenarios with geographical overlays



Discussing the best places community strategy building



Reaching out to varying resident groups

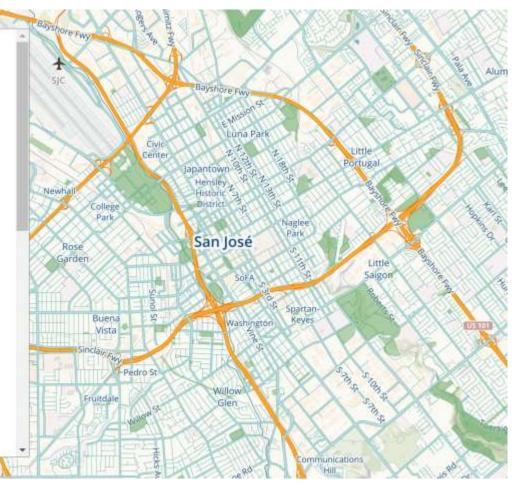
Công Viên và những Nơi Giải Trí

Công Viên và những Nơi Giải Trí (sân banh, vườn, công trường, v.v.) tạo cơ hội để chúng ta chơi, tập thể thao, nghỉ ngơi, và quây quần.

Xin dùng đinh ghim mầu hồng này để định vị trí những công viên, hay nơi giải trí ưa thích nhất của quý vị. Xin dùng đình ghim mầu xanh để định vị trí những công viên, hay nơi giải trí mà quý vị thường thăm viếng nhiều nhất.

Những công viên, hay nơi giải trí ưa thích nhất

Những công viên, hay cơ sờ giải trí thường lưu viếng nhất



Participatory built heritage inventory

2/6 Vilka gamla byggnader är värdefulla för dig?

Byggnader som är värdefulla för kulturhistorien eller landskapet har märkts ut på kartan.

Anvisning: Välj objekt genom att klicka på kartan. Berätta vad du anser om byggnaden och hurdana minnen som är förknippade med den. Du kan förminska boxen med knappen i övre vänstra hörnet.

Tycker du att någon värdefull byggnad, som kanske inte längre finns, saknas på kartan? På nästa sida kan du kan lägga till nya objekt på kartan.



Bub Handetslaget yen 39

C Bing satellite MapBox

merraia

Q

-1

Den före detta folkskolan i Nickby är en lång träbyggnad med sadeltak. Den ursprungliga folkskolan byggdes år 1938, men den brann ned är 1951, efter vilket byggnaden återuppfördes med modifikation. Byggnaden har fungerat som daghem och senare som lokal för specialundervisningen vid finska högstadiet.

Vad anser du om detta objekt?

Klockars Jussas

Svanbacka

Hemfrid

Brobacka

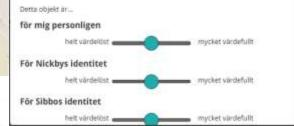
Fridborg

Elektric

Dalbacka yagsområdet Rosbacka

Noges

Brandstationen



Crowdsourcing feedback using a sketch map

After clicking "Save" you will return to this page and can repeat the process for other locations that you like.

A second pin, used the same way, is provided to indicate places that are problematic or features that you don't think are appropriate. You can place as many of these pins as you like.

If you have questions about a particular spot on one of the concepts, use the yellow "Questions" pin to indicate where, you can then enter your question in the pop-up.

What I like Select this pin to mark all the places or elements you like on the site plan concept

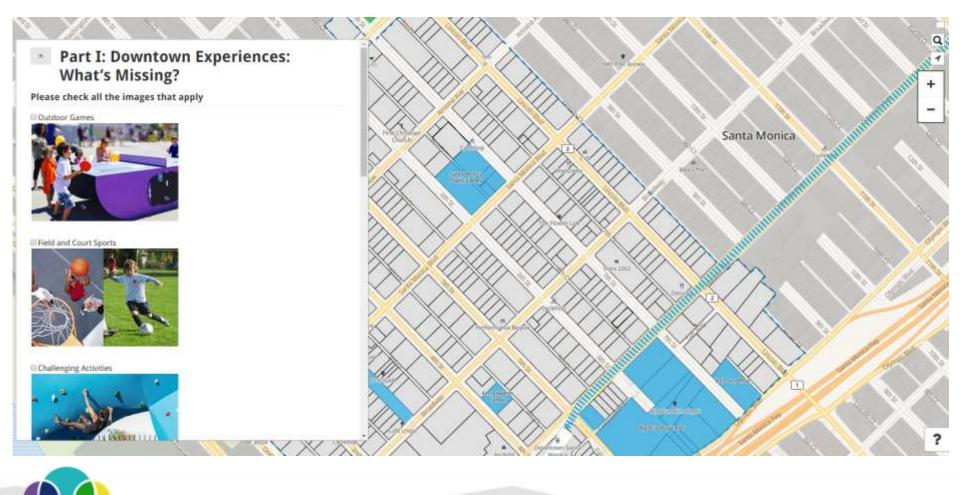
What I Don't Like Select this pin to mark all the places or elements you do not like on the site plan concept

Questions Use this pin to identify where on the concept you have questions

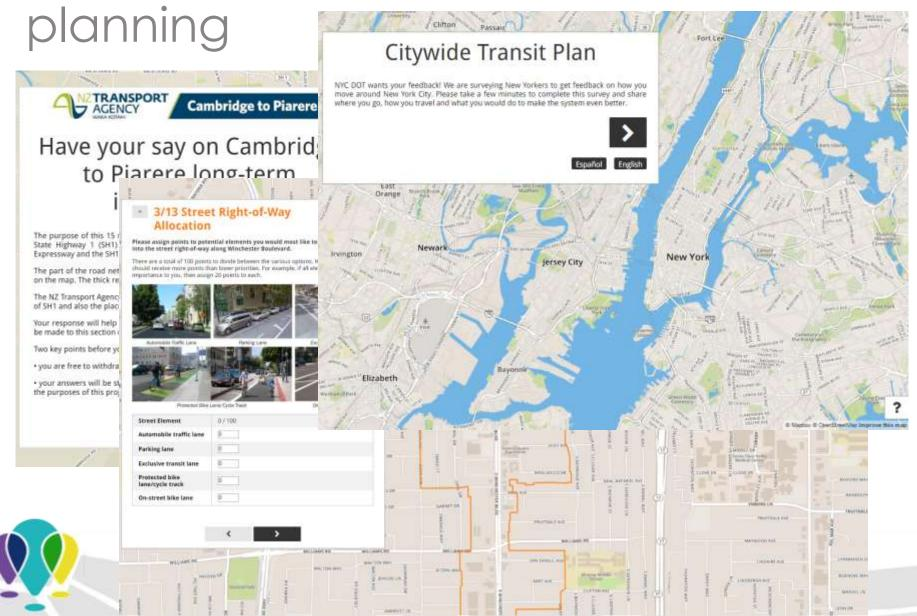




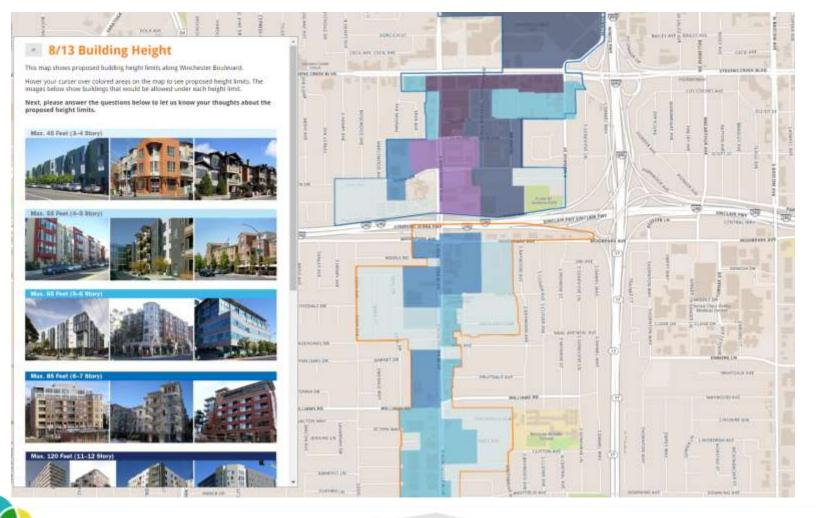
Co-designing the downtown of Santa Monica, California




Participatory transportation



Visualising future structure on a map



Recipe for influential participation



It has to be fun! It has to be visually appealing! Don't play games with your residents! You need use the gathered data! Be creative! Don't be scared of the public! Early bird cathes the worm!

Technology is not the answer to problems of participatory planning – learning by doing and wanting to do good quality participation matters