

Organized by





Main Supporters



Here The Area of the Area of







EMBRACING OUR SMART WORLD WHERE THE CONTINENTS CONNECT: ENHANCING THE GEOSPATIAL MATURITY OF SOCIETIES 6–11 May 2018, İstanbul

A Unique Point on Earth

John HOHOL, USA Curtis SUMNER, USA









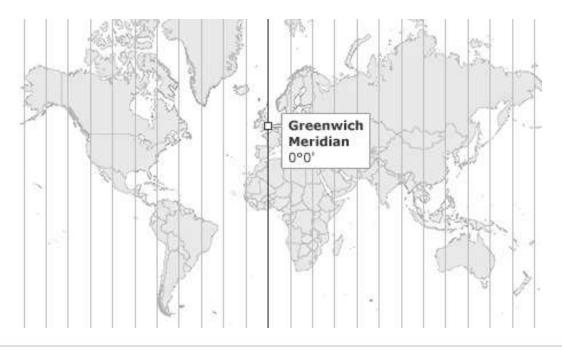






Most people are aware of the Greenwich Meridian.

Set as 0 degrees longitude, it separates east from west in the same way that the Equator separates north from south. It also sits at the center of our system of time zones























However, few people are aware of the four unique locations on earth where 45 degrees latitude and 90 degrees longitude intersect

Each is exactly halfway latitudinally (90°) between the Greenwich Meridian (0°) and the International Date Line (180°) while being exactly

halfway longitudinally (45°) from the Equator and a Pole (North/South).

Two of these spots lie in the ocean,

one in a mountainous area of northern China near Mongolia and one in Marathon County, Wisconsin USA.









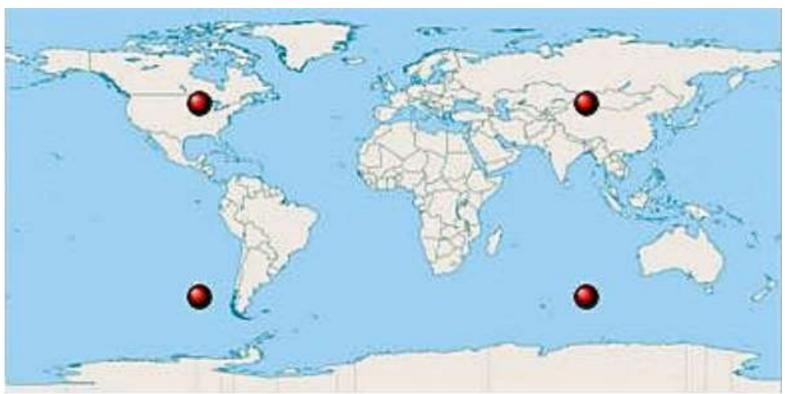






EMBRACING OUR SMART WORLD WHERE THE CONTINENTS CONNECT: **ENHANCING THE GEOSPATIAL MATURITY OF SOCIETIES**

6-11 May 2018, İstanbul



The 45 x 90 points on a world map



FIG 2018 ISTANBUL

















GEOLOGICAL MARKER

In the center

Location puts Poniatowski on the map

Associated From Wither PONIATOWSKI — John Genicki has

In 1963, John Gesicki began researching the invisible point located in the small community of Poniatowski (Poy-nee-ya-tah-skee). It took him five years to piece together the correct maps to pinpoint the exact center of the Northwest Hemisphere. By the time the U.S. Geological Survey arrived in 1969, Gesicki had the park ready for the marker. He even erected a sign highlighting the point.

Unfortunately, the sign was titled

GEOLOGICAL MARKER, not GEOGRAPHICAL MARKER.



Main Supporters















In rural western Marathon County, Wisconsin (USA), near Poniatowski, a small county park has stood since 1969 marking the intersection of the 45th Parallel North of Latitude and the 90th Meridian West of Longitude.

Why is this important?

This point in Marathon County is the most accessible as two points are located in oceans (Indian Ocean and Pacific Ocean) and one point is found in a remote location in a mountainous region of China.

















This point in the Town of Rietbrock in Marathon County, is the exact center of the Northern half of the Western Hemisphere. It is here that the 90th Meridian of Longitude bisects the 45th Parallel of Latitude meaning it is exactly halfway between the North Pole and the Equator and is a quarter of the way around Earth from the Greenwich Meridian in England.















Recently the Marathon County Parks Department in collaboration with Christopher Fieri, Marathon County Surveyor, installed a new marker and information kiosk at 45°N and 90°W to better publicize the uniqueness of this special location









E.C. CEVRE VE SEHIRCILIK

Main Supporters













EMBRACING OUR SMART WORLD WHERE THE CONTINENTS CONNECT:

6-11 May 2018, İstanbul

































EMBRACING OUR SMART WORLD WHERE THE CONTINENTS CONNECT: **ENHANCING THE GEOSPATIAL MATURITY OF SOCIETIES**

6-11 May 2018, İstanbul













Main Supporters











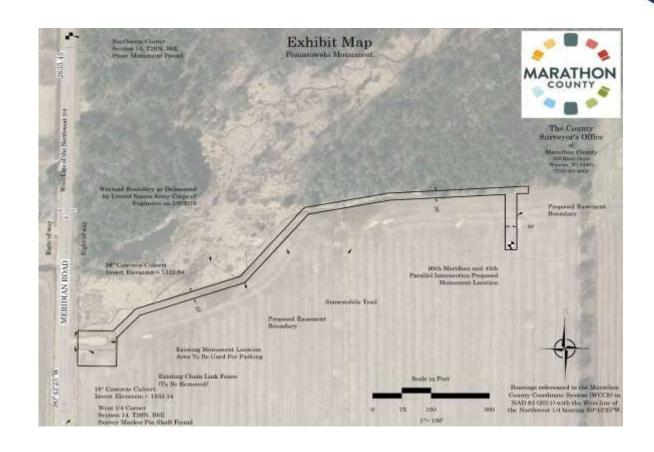
EMBRACING OUR SMART WORLD WHERE THE CONTINENTS CONNECT:

ENHANCING THE GEOSPATIAL MATURITY OF SOCIETIES

6-11 May 2018, İstanbul

























After you experience the 45 x 90 marker stop by the Wausau/Central Wisconsin Convention and Visitors Bureau to sign their visitor book



and receive a souvenir of your visit







FIG 2018 ISTANBUL















Thank You!

REFERENCES:

Christopher Fieri, Marathon County Surveyor
Wausau/Central Wisconsin Convention and Visitors Bureau

CONTACT:

John Hohol PO Box 8425 Madison, Wisconsin 53708 USA Email: jhohol@gmail.com

Curtis Sumner

National Society of Professional Surveyors

5119 Pegasus Court, Suite Q

Frederick, Maryland 21704 USA

Email: Curtis.sumner@nsps.us.com





Main Supporters







