



Organized by





Main Supporters



rs







6-11 May 2018, İstanbul

#### LALLA LANGE

# The Ancient Maps of the Salt Mine in Wieliczka

Adam Lyszkowicz, Poland

















- Introduction
- Short history of ancient maps
- German maps, description
- Methods of measurement and accuracy
- Resources















### The importance of salt

- For thousands of years, salt has played a huge role in:
  - the economy,
  - politics,

2018

- and even religious beliefs.
- > It was a symbol of wealth.
- ➤ Knowledge of the importance of salt in ancient time is based mainly on research into the areas of excavation (salt mines).







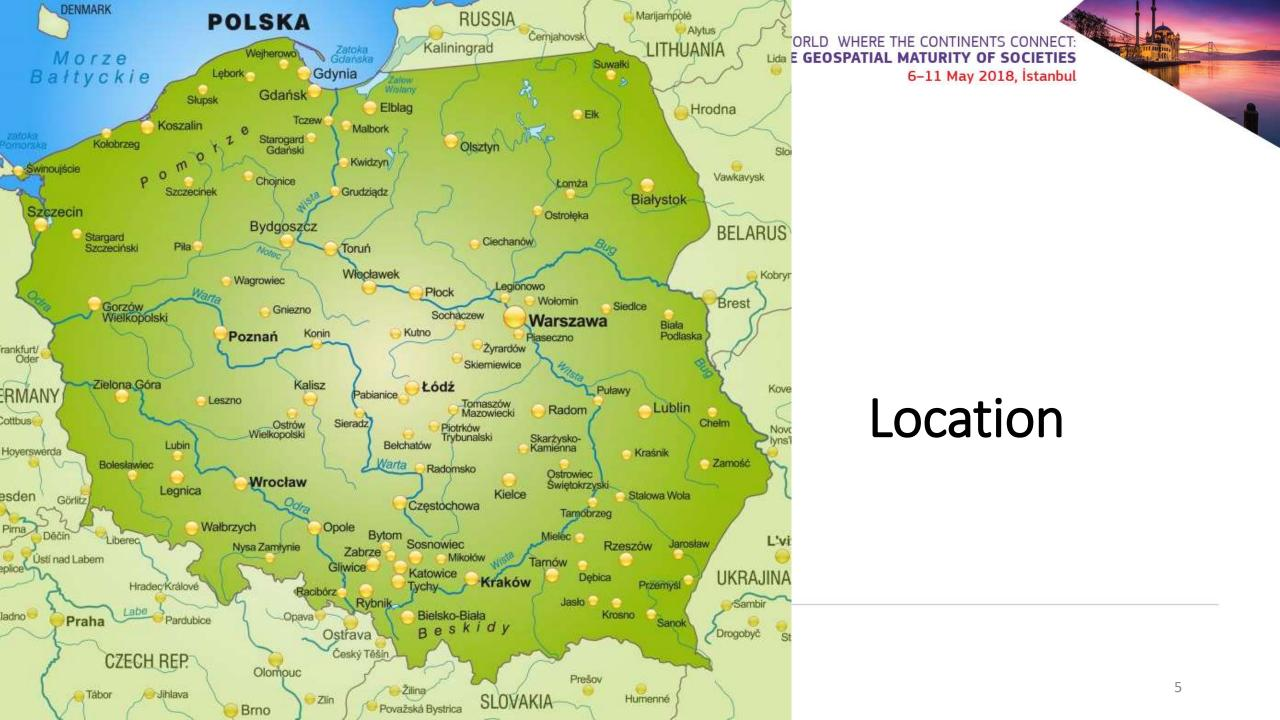
Main Supporters











EMBRACING OUR SMART WORLD WHERE THE CONTINENTS CONNECT:
Present view of Wieliczka Center With Payton Embracing the geospatial maturity of societies all









- Mine has 9 levels,
  - the first level Bono reaches a depth of 64 meters,
  - the last lies 327 meters beneath the surface of the Earth.
- The total length of sidewalks connecting approximately 3000 workings places:
  - sidewalks, ramps, operating chambers, lakes, shafts, manhole handling exceeds 300 km.
- Volume of workings space is about 7.5 million m<sup>3</sup>.




















### Short history of ancient maps of mine

- In the history of mine we can find statement that the first surveyor of the mine was in the 16th century Peter the Frenchman.
- Around year 1600 surveying works in the salt mine Wieliczka were performed by the Tabenhey, prist of St. Nicholas Church in Krakow.
- In the year 1636 manager Andrzej Górski brought from Sweden the surveyor who name was Martin German.
- The result of his work were:
  - four maps marked with Roman numerals I, II, III, IIII, which until now only three maps exist.

















German map I of Wieliczka town



- Terrain is not shown on the map.
- On a map are plotted stream and a few ponds
- On a map are shown streets, however without no names, labelled is only market.
- Marked on map village fields, gardens and orchards
- Building plots, the yards, hollows, ponds, new shaft.
- Churches,
- Industrial buildings or pits.



















German map III, the second level of the mine





- magnetic traverses,
- characteristic points on the surface were projected on these simple traverses using right angle prism.



















- accuracy of the German maps was estimated by Poczobut-Odlanicki and Milewski in 1958,
- differences from 0.5 to 1%,
- very high as for surveying in XVI century.















6-11 May 2018, İstanbul



# Thank you for your attention













