
# **XXVI FIG CONGRESS**

110-11 May 2018, İstanbul

GNSS CORS Technology Implementation in the Oil and Gas Industry

-Benefits & Challenges





EMBRACING OUR SMART WORLD WHERE THE CONTINENTS CONNECT: ENHANCING THE GEOSPATIAL MATURITY OF SOCIETIES

Disclaimer: The views presented in the paper and slides are strictly those of the authors and do not in any way represent those of SPDC or any Shell Companies.Organized byMain SupportersPlatinum Sponsors



FIG

2018













Introduction

Outline

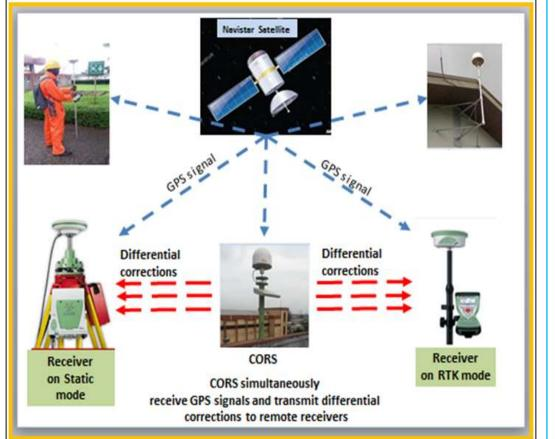
- Business case
- GPS CORS Implementation
- Business value derived

### Conclusion









## WHAT IS CORS?

Continuously Operating Reference Stations -an assemblage of GPS/GNSS receivers, computer system with data storage and remote communication capabilities.

6-11 May 2018, İstanbul

 Application in the oil and gas industry in Nigeriapositioning &mapping

EMBRACING OUR SMART WORLD WHERE THE CONTINENTS CONNECT

ENHANCING THE GEOSPATIAL MATURITY OF SOCIETIES







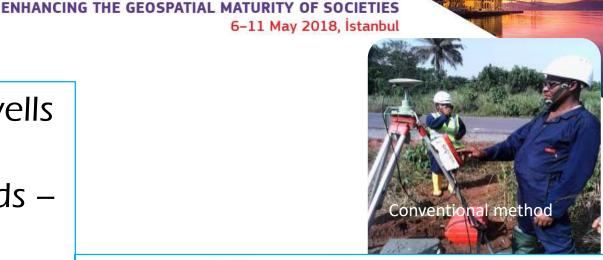






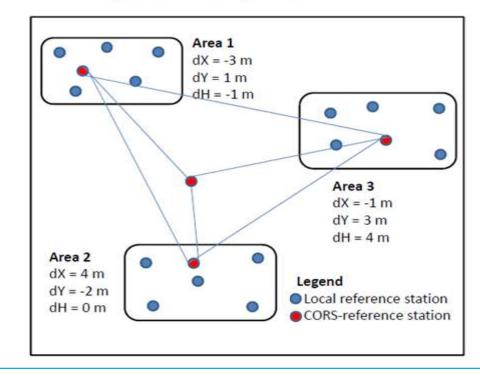
- Géodetic data integrity issues e.g. wells placement impact
- Coordinate inconsistencies across fields pipelines connecting multiple fields
- Datum harmonization issues –modelling flood mitigation and pipeline
- Searching and insitu checking control (reference) pillars is required in difficult swamp terrains
- Limited range, communication and equipment issues – conventional RTK





Whole area: defined consistent in WGS84

EMBRACING OUR SMART WORLD WHERE THE CONTINENTS CONNECT





#### ENHANCING THE GEOSPATIAL MATURITY OF SOCIETIES **GPS CORS Implementation**

Planning / Design phase

Site selection:

- open Sky including avoidance of multipath errors
- uninterrupted power supply
- redundant communication options; ۲
- security of the hardware
- site suitability testing -trial logging at multiple sites ۲
- Network design & operational coverage.
- Data storage and Management
- □ Equipment Selection:

Organized by

choice of receiver model, antenna type (choke ring) & communication.

Platinum Sponsors

Trimble

Main Supporters



6-11 May 2018, İstanbul

EMBRACING OUR SMART WORLD WHERE THE CONTINENTS CONNECT



## **GPS CORS Implementation**

Platinum Sponsors

#### 2. Installation

- Site preparation –antenna mount; Cabinet and station modules; communication systems
- □ Station Configuration / activation;
- Measurements / logging
- 3. Assurance and validation
- Equipment and range testing by users accuracy of 0.02m a 15km & 30km ranges in RTK mode for radio & GSM transmissions;
- Validation by AUSPOS using neighboring IGS COR stations; published coordinates (ITRF2008 & WGS 84).
- 4. Network solution

Organized by

Activate RTK / DGPS data transportation system via the internet leveraging GSM service provider

Main Supporters



6-11 May 2018, İstanbul

EMBRACING OUR SMART WORLD WHERE THE CONTINENTS CONNECT

ENHANCING THE GEOSPATIAL MATURITY OF SOCIETIES



## Business value derived

- Eliminated data integrity issues
- $\checkmark$  No coordinate inconsistencies & a great tool for datum harmonization
- Reduced safety exposure of field personnel
- ✓ No more search for control pillars in crude oil infested and flooded sw
- Capability to monitor personnel in remote sites for quick evacuation in invent of security and safety incidents
- □ Significant cost savings from application to projects
- ✓ 60 75% cost reduction banked in 3D Seismic acquisition; Well positioning, and pipeline laying support works
- ✓ Yearly survey costs reduction of between 15-20 percent is assured
- Other critical use cases in the oil industry include:
- $\checkmark$  UAS support for large scale mapping and flares inspection
- Deformation (subsidence) monitoring of oil storage tanks;
- ✓ Decommissioning & Restoration of wells, burrow pits and pipelines



EMBRACING OUR SMART WORLD WHERE THE CONTINENTS CONNECT

ENHANCING THE GEOSPATIAL MATURITY OF SOCIETIES

6-11 May 2018, İstanbul

Main Supporters



Organized by







#### EMBRACING OUR SMART WORLD WHERE THE CONTINENTS CONNECT: ENHANCING THE GEOSPATIAL MATURITY OF SOCIETIES 6–11 May 2018, İstanbul

## Challenges & Conclusion



#### Challenges

- Limited in-country expertise -single sourced "specialist".
- Defective power supply in-country -significantly constrained choice of stations to oil facilities.
- Limited 4G LTE internet services within the oil industry operational areas -forcing dependence on rather expensive standalone VSAT communication option.
- Prospective users are constrained to acquire compatible Radio/GSM modem for connectivity to the base stations.



#### Conclusion

The implementation is a game changer in Survey service delivery within the oil industry, and should be extended to establishing Land Information Systems (LIS) in developing Countries including Nigeria that are yet to implement.

Interestingly, the service can be commercialized to generate additional revenue stream







EMBRACING OUR SMART WORLD WHERE THE CONTINENTS CONNECT: ENHANCING THE GEOSPATIAL MATURITY OF SOCIETIES 6–11 May 2018, İstanbul







