



ORGANISED BY





















6-11 May 2018 ISTANBUL

EMBRACING OUR SMART WORLD WHERE THE CONTINENTS CONNECT:

ENHANCING THE GEOSPATIAL MATURITY OF SOCIETIES

Ancient Smart Cadastrate: Akarçaytepe Cadastral Map

Assist. Prof. Dr. Şirin Gülcen Eren

Süleyman Demirel University

Faculty of Architecture

Department of City and Regional Planning

FIG 9527

ORGANISED BY

09.05.2018















6-11 May 2018 ISTANBUL

EMBRACING OUR SMART WORLD WHERE THE CONTINENTS CONNECT:

ENHANCING THE GEOSPATIAL MATURITY OF SOCIETIES

DETERMINATION- STATEMENT

April 2017 ... Şanlıurfa Museum

Akarçaytepe Line-Decorated Stone Plates (Akarçaytepe Plates)

(Arimura et al. (2000); Özbaşaran et al., (2007:183), Özbaşaran (2008))

As they have lined design and sloppy structure, plates are thought to have a spatial dimension and are a 3-D presentation of a land order with farming purpose.

May 2017 .. The research begins
The permission to analyse and publicise is
granted for 3 plates

Over 300, pieces at least 9000 years old (Özbaşaran, 2008)



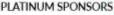




















6-11 May 2018 ISTANBUL

EMBRACING OUR SMART WORLD WHERE THE CONTINENTS CONNECT:

ENHANCING THE GEOSPATIAL MATURITY OF SOCIETIES

METHOD OF STUDY

Multidicipliner approach and interdicipliner method

Dynamic Systems Theory

The relation of archelogical findings to the city planning discipline has been evaluated together with space and time dimensions

Where the plates locate and their spatial technical characteristics are determined with

The acceptance....

No major topographical change and settlement pattern bears the traces of previous ages

Scale analysis.. 2 ways



ORGANISED BY













6-11 May 2018 ISTANBUL

EMBRACING OUR SMART WORLD WHERE THE CONTINENTS CONNECT:

ENHANCING THE GEOSPATIAL MATURITY OF SOCIETIES









None of the stone Plates analyzed refers to the cadatral pattern visible in Akarçay

Housing area -Agricultural area Differentiation

Later analysis showed ...different land uses with motifs (housing, agricultural lands, roads, springs, geographical thresholds, etc.)





















6-11 May 2018 ISTANBUL

EMBRACING OUR SMART WORLD WHERE THE CONTINENTS CONNECT:

ENHANCING THE GEOSPATIAL MATURITY OF SOCIETIES

Euphrates River
Narrow valleys and plains
An area of almost 13.646 km² is searched.



Cadastral design scanned and searched



















6-11 May 2018 ISTANBUL

EMBRACING OUR SMART WORLD WHERE THE CONTINENTS CONNECT:

ENHANCING THE GEOSPATIAL MATURITY OF SOCIETIES

Calculations were made according to human walking distance for 2-3 days in relation to Akarçaytepe.

Topography control

Agricultural production methods and architectural characteristics of that period and settlement location selection criteria

Plate shapes, slope direction, number of cadastral divisions, direction of parcel divisions, and hill-top location of settlements were compared with the land order and geographical references.















6-11 May 2018 ISTANBUL

EMBRACING OUR SMART WORLD WHERE THE CONTINENTS CONNECT:

ENHANCING THE GEOSPATIAL MATURITY OF SOCIETIES

RELATION OF AKARÇAY TEPE LINE-DECORATED STONE PLATES WITH ANCIENT MAPS

Catalhoyuk (Wall) Map (6200±97 B.C. (Gökgöz, 2009), 6150 B.C. (Soja,2000:40))





















6-11 May 2018 ISTANBUL

EMBRACING OUR SMART WORLD WHERE THE CONTINENTS CONNECT:

ENHANCING THE GEOSPATIAL MATURITY OF SOCIETIES

Kingdom of Babylonian Period Map (Mappa Mundi (1300 B.C.)), Clay Tablet, British Museum, Plate 48



Roman Empire City Plan, 203-211 A.D. Marble Plate.



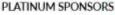




















6-11 May 2018 ISTANBUL

EMBRACING OUR SMART WORLD WHERE THE CONTINENTS CONNECT:

ENHANCING THE GEOSPATIAL MATURITY OF SOCIETIES



Plate scale 1/1000









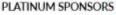




















6-11 May 2018 ISTANBUL

EMBRACING OUR SMART WORLD WHERE THE CONTINENTS CONNECT:

ENHANCING THE GEOSPATIAL MATURITY OF SOCIETIES

Yeşilözen



Plate scale 1/1000























6-11 May 2018 ISTANBUL

EMBRACING OUR SMART WORLD WHERE THE CONTINENTS CONNECT:

ENHANCING THE GEOSPATIAL MATURITY OF SOCIETIES

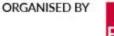


Nizip

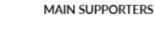


























6-11 May 2018 ISTANBUL

EMBRACING OUR SMART WORLD WHERE THE CONTINENTS CONNECT:

ENHANCING THE GEOSPATIAL MATURITY OF SOCIETIES

TECHNICAL SPECIFICATIONS



Line drawings are almost equal and measurements are formed by integers and decimals

There is linear processing. Rulers were used and plates were ornamented from left to right in the direction of changing contours

Neatly carved holes and short lines were determined on the plates. Short lines are located where the plate lines are curving.

Holes must be the presentation of clean water and irrigation system wells /qanats.

A part of a support system for the agricultural society to sustain.

Constant ecological and social conditions for certain crop sets same design language for different systems



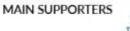


























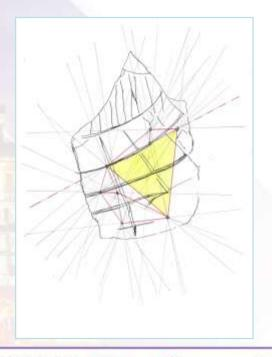
6-11 May 2018 ISTANBUL

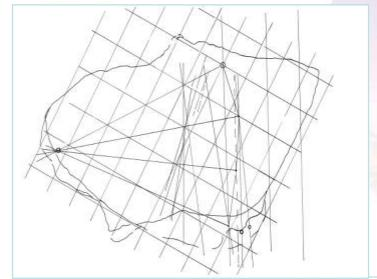
EMBRACING OUR SMART WORLD WHERE THE CONTINENTS CONNECT:

ENHANCING THE GEOSPATIAL MATURITY OF SOCIETIES

Common parallelism
Major lot lines are extended
3,2 cm x 4,2 cm. (13.44 cm²)

GRID SYSTEM
Formed by rectangels
inclined



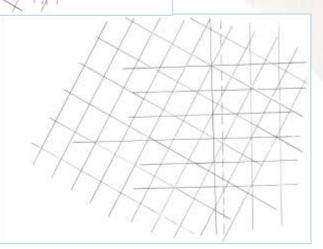


Short lines are extended

A grid rotation systematic

Triangulation Measurement Method

for the calculation of slopes and areas





















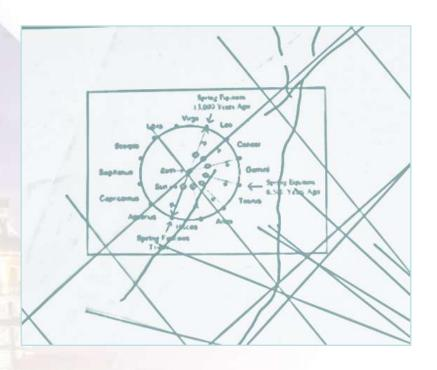




6-11 May 2018 ISTANBUL

EMBRACING OUR SMART WORLD WHERE THE CONTINENTS CONNECT:

ENHANCING THE GEOSPATIAL MATURITY OF SOCIETIES



Placing the Spring Equinox and North axis to the grid, plates are dated to the end of the Age of the Leo (8.640 BC).

Produced at the Pre-Pottery Neolithic Age, they are at least 10.658 years old.

Older than the Çatalhöyük Map















6-11 May 2018 ISTANBUL

EMBRACING OUR SMART WORLD WHERE THE CONTINENTS CONNECT:

ENHANCING THE GEOSPATIAL MATURITY OF SOCIETIES

CONCLUSIVE REMARKS

Land order as a system construct in terms of spatial planning has been continuing since thousands of years.

Maps, urban plans, and models are a way to explain or to redefine space and land order in the second or third dimension.

Land order in all Plates were drawn with the same technic.

Their design refers to different land uses and zoning principles and their technical specifications provides us their production method and date of production.

spatial structure and relations, spatial networks, land order design, social relations, and the level of technic and technology

3-D scaled cadastral map and a spatial plan ...in characteristic















6-11 May 2018 ISTANBUL

EMBRACING OUR SMART WORLD WHERE THE CONTINENTS CONNECT:

ENHANCING THE GEOSPATIAL MATURITY OF SOCIETIES

a proof of a dynamic system.... primitive technology with high technic stagnancy and change of form and function are exercised at the same time.

SMART CADASTRATE

A product of craftsmanshipartisans ... the first mappers and planners

a proof of social consensus of future rights on land

Every plate belongs to a different early settlement of the Pre-Pottery Neolithic Age in the Southeastern Anatolia and

presents the initial phases of urbanization and farming

Multidisciplinary perspectives are meaningful for presenting the relation of archaeological findings to the city, urban life, and **Urban Theory**.

This approach can be implemented during all archaeological excavations, which means a new development with a different perspective and a method.

