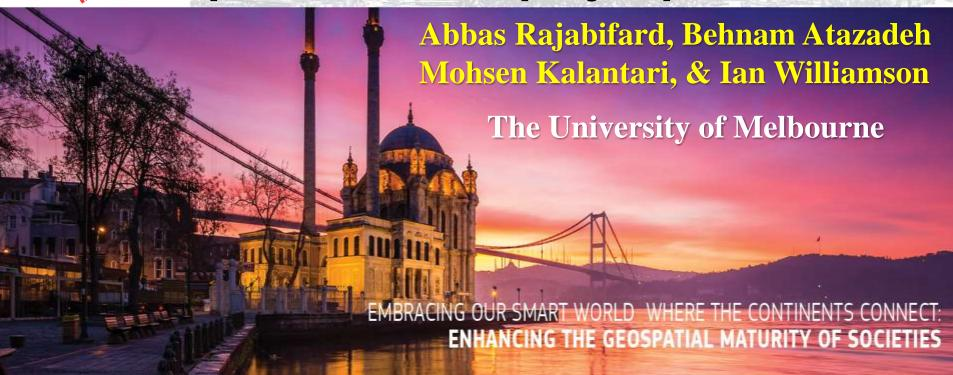
FIG 2018 ISTANBUL TANBUL TAN

New Method for Integrating 3D Spatial Information of Vertically Stratified Ownership Properties into the Property Map Base



Organized by





Main Supporters



Platinum Sponsors







ACKNOWLEDGMENT

CSDILA THE CENTRE FOR SPATIAL DATA INFRASTRUCTURES 8 LAND ADMINISTRATION

3D Property Ownership Map Base Project for Smart Urban Land Administration

Australian Research Council Linkage Project 2017-2019 (LP160100292)



Australian Government

Australian Research Council

This project aims to develop solutions for accommodating 3D data derived from regulatory urban subdivision processes into the current 2D property map base.



Environment, Land, Water and Planning





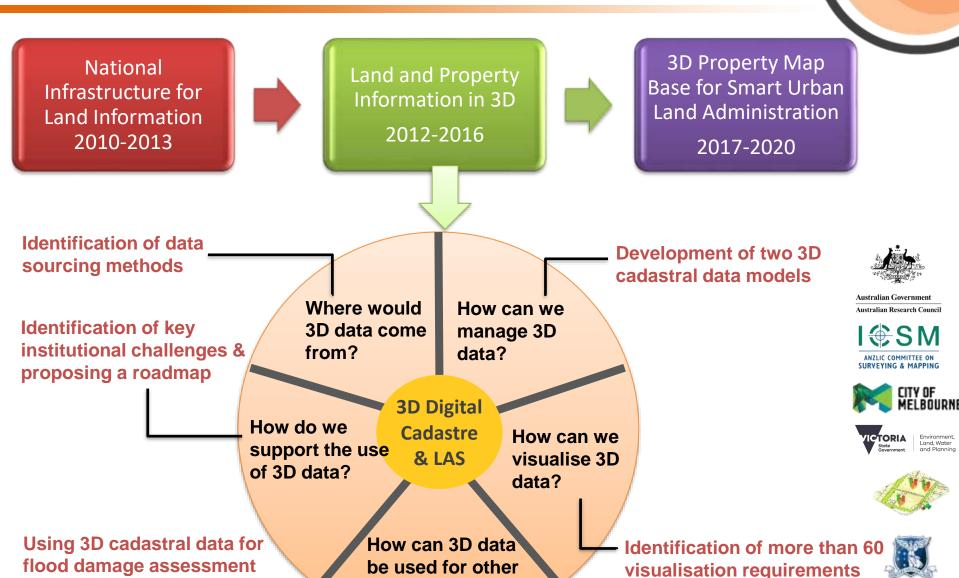




Journey - Major Projects



MELBOURNE

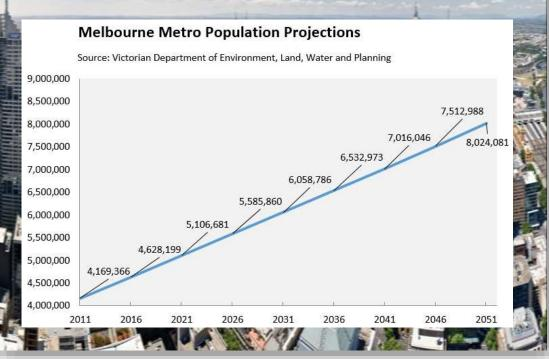


applications?

Urbanisation and Complex Developments



Urban environments are growing in the vertical dimension as result of urbanisation











Environmer Land, Wate and Planni





Current Property Map Base are 2D

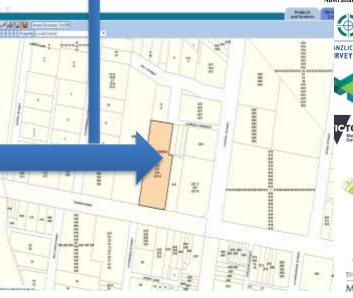
The spatial dimensions of properties located above and below the ground are not represented in property map bases of most jurisdictions around the world.

 Current approach relying on 2D subdivision plans provides a fragmented representation of spatial arrangements of vertically located

properties.



Australian Government



Consequences of 2D Approach

- CSDILA
 THE CENTRE FOR SPATIAL OATA INFRASTRUCTURES & LAND ADMINISTRATION
- Extra surveying activities in complex ownership situations.
- Costs associated with duplication of 3D spatial information.
- It **affects the reputation of authorities** responsible for maintaining the property map base and providing critical spatial information services to the community.
- Unpredictable damages can be done to other assets, particularly those assets located below the ground.
- Ineffective support for spatially enable decision making in managing and planning other aspects of urban settings (e.g. launching National Broadband Network for multi-level developments)











Property Map Base

CSDILA
THE CENTRE FOR SPATIAL
DATA INFRASTRUCTURES
& LAND ADMINISTRATION

- Property map bases represent the most complete, authoritative graphical representation of land parcel and property boundaries (cadastral information).
- **Property map bases** are core business for land registries, national mapping agencies and local governments.
- Property map bases are an enabling infrastructure and a source of intelligence to support land and property decision-making across government, businesses and communities.







Challenges in Developing a 3D Property Map Base



Spatial Integrity Challenges

- A single 3D property object is defined by a valid volume.
- Spatial validity of legal interests associated with a set of 3D property objects (e.g. Common properties) or the whole 3D property map base.

Challenges in 3D Boundary Query and Analysis

 An appropriate spatial query language to identify the spatial relationships between 3D property boundaries and their corresponding physical elements.







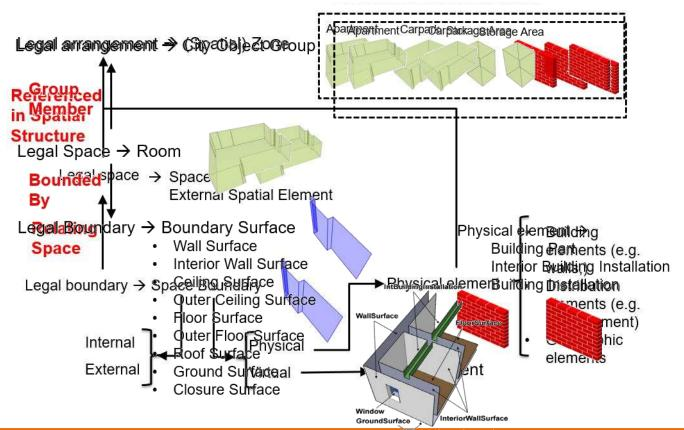




Spatial Data Models for 3D Property Map Base

CSDILA
THE CENTRE FOR SPATIAL
DAYA INFRASTRUCTURES
& LAND ADMINISTRATION

- LADM (Land Administration Domain Model)
- IFC (Building Information Modelling)
- CityGML (3D City Information Models)















Potential 3D Platforms

CSDILA
THE CENTRE FOR SPATIAL
DATA INFRASTRUCTURES
& LAND ADMINISTRATION

- Spatial Databases (Oracle Spatial, PostGIS)
 - These DBs provide the ability to store and manage 3D spatial data

3D City Database:

- A free geospatial database to managing 3D urban information models
- Based on the CityGML schema
- Enables complex analyses in the urban context

BIMServer

- An open source server for managing BIM models on the cloud
- Based on IFC schema
- Querying and visualising BIM models on the web



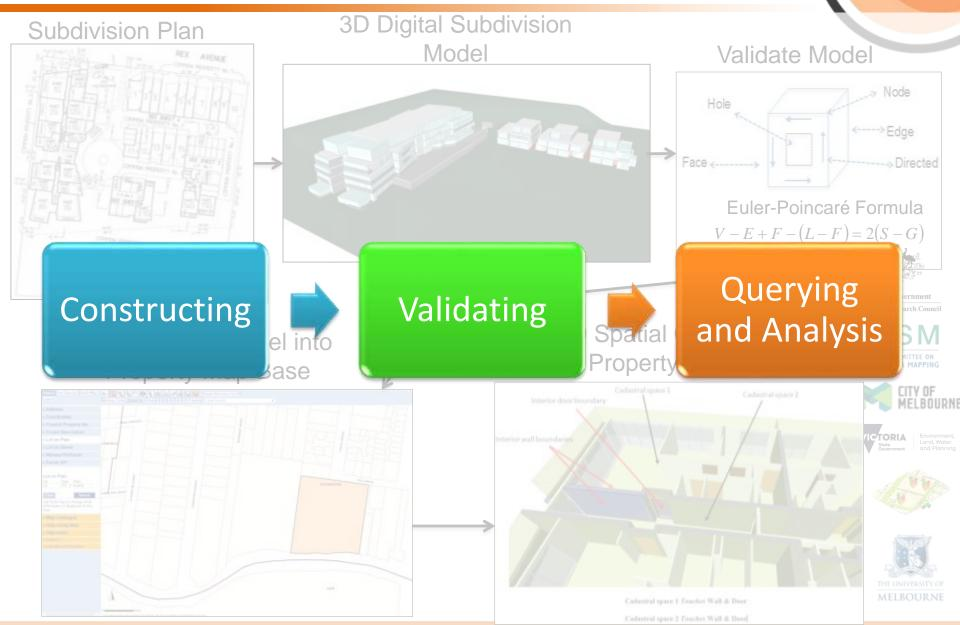








Pathway Towards 3D Property Map Base



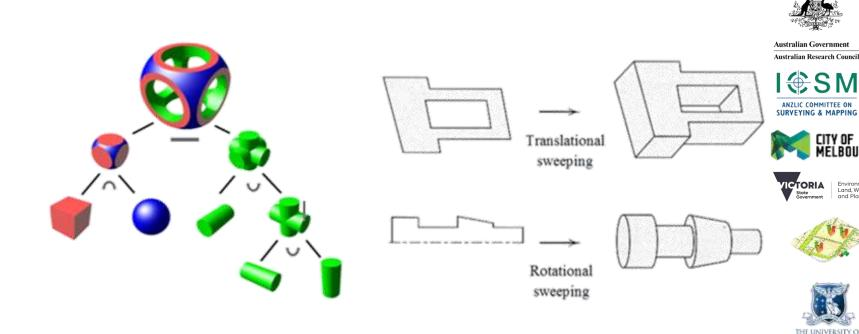
Constructing 3D Digital Property Models



MELBOURNE

User Friendly Solid Modelling Approaches in **CAD** and **BIM**

- Constructive Solid Geometry (CSG)
- Sweeping



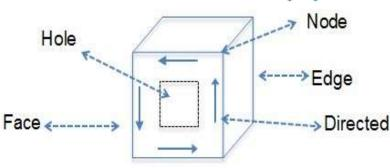
(Wikipedia, 2014), (Anand, 1996)

Validating 3D Digital Property Models

- To adopt the boundary representation (B-rep) with full Topology of 3D property objects and develop process for engineering validation rules.
- The geometry of 3D property objects (could be in Constructive Solid Geometry-CSG or sweeping solid), should be converted into B-rep-based solid models.



Geometrical rules specific to 3D property objects (eg. no overlaps/no gaps) must be applied.



F-E+V-L = 2(S-G)



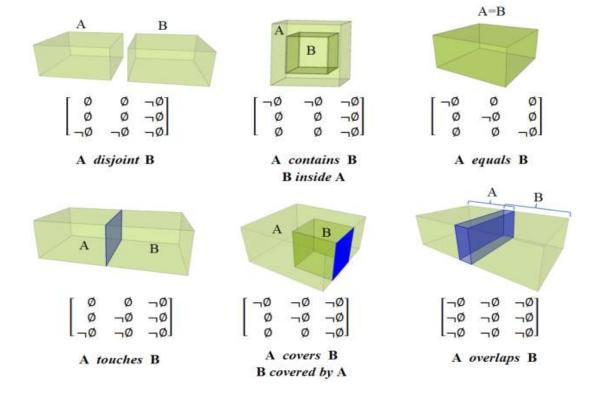
3D Spatial Query and Analysis

THE CENTRE FOR SPATIAL DATA INFRASTRUCTURES & LAND ADMINISTRATION

Topological Operators

- The 9-Intersection Model

$$I = \begin{bmatrix} A^o \cap B^o & A^o \cap \partial B & A^o \cap B^e \\ \partial A \cap B^o & \partial A \cap \partial B & \partial A \cap B^e \\ A^e \cap B^o & A^e \cap \partial B & A^e \cap B^e \end{bmatrix}$$

















3D Spatial Query and Analysis

CSDILA
THE CENTRE FOR SPATIAL
DATA INFRASTRUCTURES
& LAND ADMINISTRATION

Topological Operators

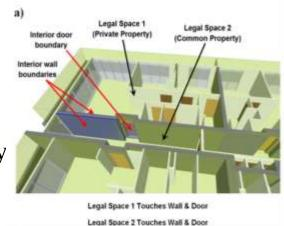
- The 9-Intersection Model

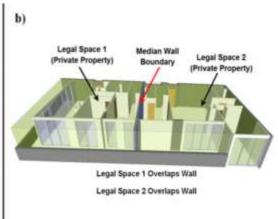
$$I = \begin{bmatrix} A^o \cap B^o & A^o \cap \partial B & A^o \cap B^e \\ \partial A \cap B^o & \partial A \cap \partial B & \partial A \cap B^e \\ A^e \cap B^o & A^e \cap \partial B & A^e \cap B^e \end{bmatrix}$$

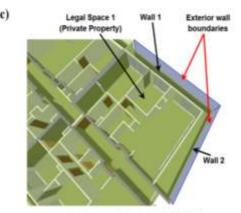
A Touches B → Interior Boundary

A Overlaps B → Median Boundary

A Covers B \rightarrow Exterior Boundary







Legal space 1 Covers Wall 1 & Wall 2

New Attributes of 3D Property Map Base

- CSDILA
 THE CENTRE FOR SPATIAL
 DAYA INFRASTRUCTURES
 & LAND ADMINISTRATION
- Spatial location of vertically located properties can be clearly determined in 3D property map base.
- Changes in current practices: Stakeholders need to interact and communicate in a 3D digital environment.
- The authorities can make better decisions when a new development is constructed, 3D property map base can represent how this development will affect surrounding properties (underground/aboveground).











New Attributes of 3D Property Map Base



Emergence of **new use cases** for property map bases:

- Estimating the density of occupancy in 3D space.
- 3D analysis based on population and employment forecasting to enable capacity modelling of existing and proposed services.
- Produce interactive and narrative products,
 which facilitate better community participation in the decision-making process.





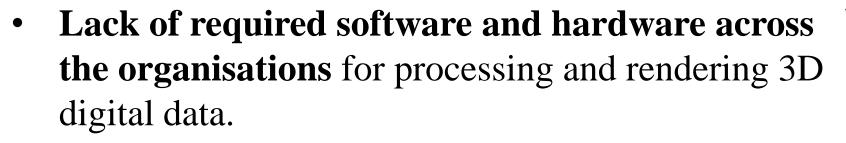






Obstacles to Realise 3D Property Map Base

- CSDILA
 THE CENTRE FOR SPATIAL
 DATA INFRASTRUCTURES
 & LAND ADMINISTRATION
- **Institutional barriers** in the current legislative and policy settings, as well as organisational culture of jurisdictions.
- The new **3D digital validation rules** must be **rigorously reviewed and approved** by the authoritative organisations.













Takeaway Messages

- 3D property map base could provide solutions to resolve spatial problems in communicating and managing vertically stratified properties.
- Development of 3D property map base entails **technical and institutional challenges**.
- A new approach for integrating 3D property information vertically stratified ownership properties, into the current 2D property map base was proposed.
- The integrated 3D digital representation of the property map base would provide intelligence in making spatial decisions with legal ownership of underground and above ground properties.















Thank You

abbas.r@unimelb.edu.au

www.csdila.unimelb.edu.au









