

DEPARTMENT OF SURVEY, MAPPING AND GEO-INFORMATION OF VIETNAM

BUILDING NSDI IN VIETNAM: RESULTS AND CHALLENGES

Hanoi, 23, April, 2019

Mrs. Do Thi Thu Thuy

Department of Survey, Mapping and Geo-information of Viet Nam

CONTENT

- 1. History of Legal frame of NSDI;
- 2. Current situation: Core data, Standard, partnerships, capacity...
- 3. NSDI Development plan.

LEGAL FRAME

STT	Year	Legal document	Content
1	Jan.2 002	Degree on Survey and Mapping	Regulations on management of geodesic and cartographic activities nationwide
2	May.2 015	Revision of Degree on Survey and Mapping	Add content "Development, updating and exploitation of SDI". But there is no specific provision for the implementation of this task
3	Jun. 2018	Law on Survey and Mapping	 NSDI Chapter in new Law defines the legal basis, responsibilities, infrastructure and core datasets for NSDI development Regulations on responsibility of the agencies under the Government in building NSDI. Components of NSDI. Geographic data services. National geo-portal.

LEGAL FRAME

STT	Year	Legal document	Content
4	Mar. 2019	Degree on Survey and Mapping	 Define detail activities: Develop a 10-year period strategy for NSDI development. MONRE presided over and coordinated with relevant ministries to develop plans to implement the objectives and tasks of the strategy. Data components in NSDI are built on the principle that each type is built by only one agency, not duplicated.
5	Apr. 2019	Government Decision	Approve main tasks: MONRE chaired and coordinated with ministries to develop NSDI strategies and plans; Integrating data into the national geographic portal. Other ministries and provinces develop the specialized data
6	Aug. 2018	Government Decision	Established E-Gov

STANDARD

ISO TC 211

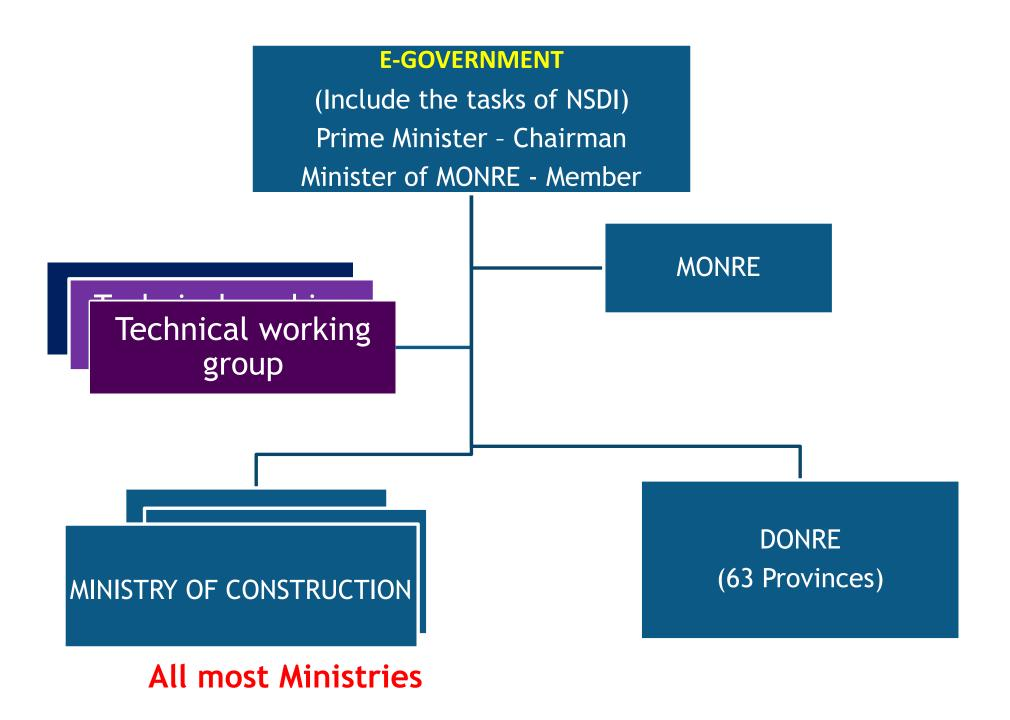
NATIONAL TECHNICAL REGULATION ON STANDARD OF GEO-SPATIAL DATA (2012)

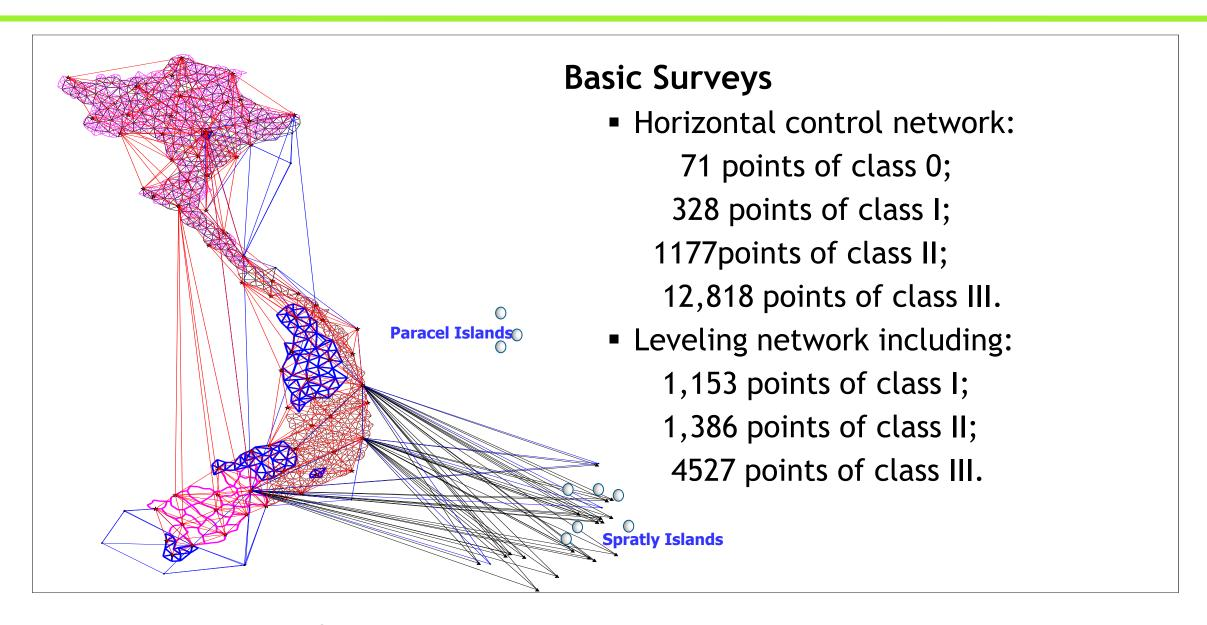
Technical regulations on geographic database at 1:2.000; 1:5.000; 1:10.000 scale

Technical regulations on updating of geographic database

Technical regulations on establishment of national topographic map at 1:2.000; 1:5.000; 1:10.000 scale

NATIONAL GEO-SPATIAL DATA INFRASTRUCTURE Specialized Data Fundamental Data M Н Cadastral National Geodetic Land use R network O Water resources National geo-spatial, Geological, mineral topographic map M N Soil Air-photo, satellite image, Forest N Underground structure, Province, R Urban Planning... National boundary map maritime routes, sea Administrative map Disaster Ε Transportation Geographical names





CORS network

Step 1: 2017-2019: Build up NRTK CORDS in the Middle area, completed GEODETIC CORDS and up grated DGPS CORDS (65 stations).

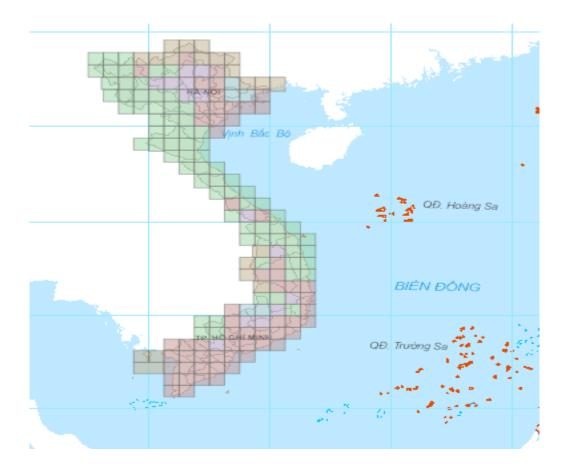
Up to now completed 17 stations in the northern provinces.

Step 2: 2020-2025: Expand area covered with NRTK CORDS

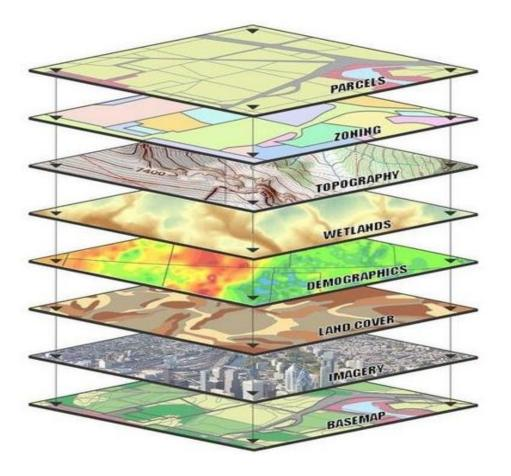
After 2025: VN Geo-Net has more than 160 stations.



Topographical map in smaller scale at 1:25.000;1:100.000;
1:250.000; 1:500.000 and
1:1.000.000 (long time ago 1966-2000)



- Geo-database and topographical map at scale 1:2,000 and 1:5,000 on urban areas and focal economic zones (Completed 2005-2008)
- Geo-database and topographical map at scale 1:10,000 covered whole country (Completed 2005-2008)
- Geo-database at scale 1:10,000 covered whole country (Generated from Geo-database at scale 1:50,000 in 2015)



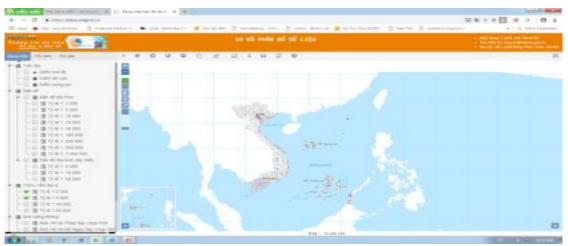
- DEM covered whole country with accuracy: 0.8 m 7 m.
- DEM covered coastal delta with accuracy: 0.2m to 0.4m.



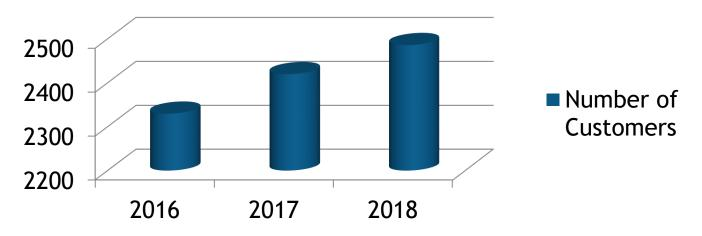
GEO-PORTAL

https://bdvn.mapvn.vn/

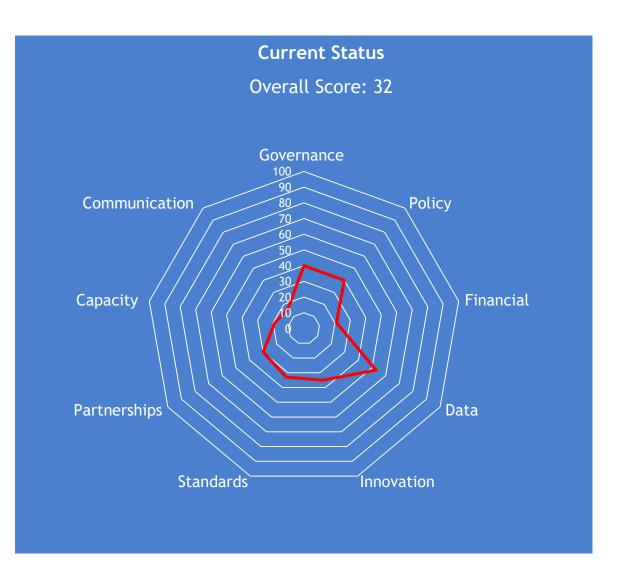
- Managed by DOSMVN,
- Maintain Core data,
- Look up data in catalog, Metadata,
- Allow pay and download data.



Number of Customers



IGIF - Vietnam Diagnostic



IGIF Diagnostic Tool was conducted to evaluate the current status of Vietnam's Geospatial Information Management (GIM)

> Advantages:

- Vietnam Government is promoting E-Gov, Smart City, Industry 4.0.
- New Law, Degree, Decision set up the frame for coordinating and establishing NSDI.

> Main Challenges:

- Difficulty in data exchange and sharing;
- Data sharing policies not available;
- Limited Long-term funding;
- Lack of high quality human resources;
- Partnerships, Capacity, Communication.

NSDI DEVELOPMENT PLAN

(Following the Gov Decision in April 2019)

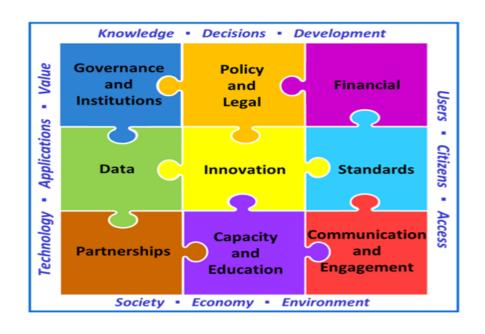
2021

2019 - 2021

- Strategy, Master Plan
 - Complete standards and technical regulations
 - Complete Fundamental Data
 - Integrate some specialized data
 - Building Vietnam Geo-Portal

- Complete Coordination mechanism and policy
- Manage and develop Vietnam Geo-Portal
- Update data of NSDI regularly

NSDI DEVELOPMENT PLAN



Within 2019 Conduct:

- IGIF Socio-Economic Assessment to evaluate the benefits of a functional NSDI;
- IGIF Policy Alignment work to enhance the justification of NSDI development;
- Prepare Strategy of NSDI development;
- Review and edit standards and technical regulations;
- Building Vietnam Geo-Portal framework.

THANK YOU FOR YOUR ATTENTION!