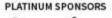




ORGANISED BY











Practical Considerations in Implementing a Geoid Monitoring Service (10062)

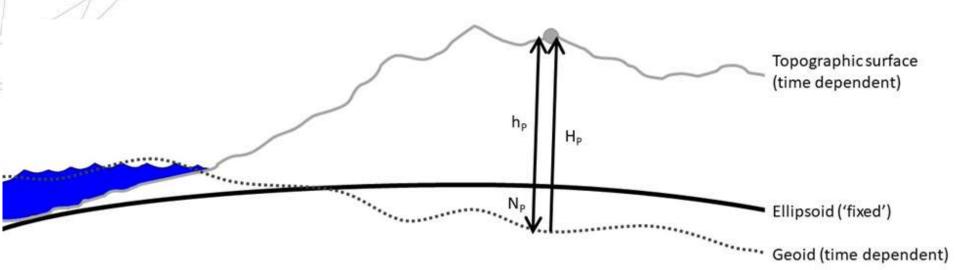
Ahlgren, Kevin M.

NOAA's National Geodetic Survey

Outline

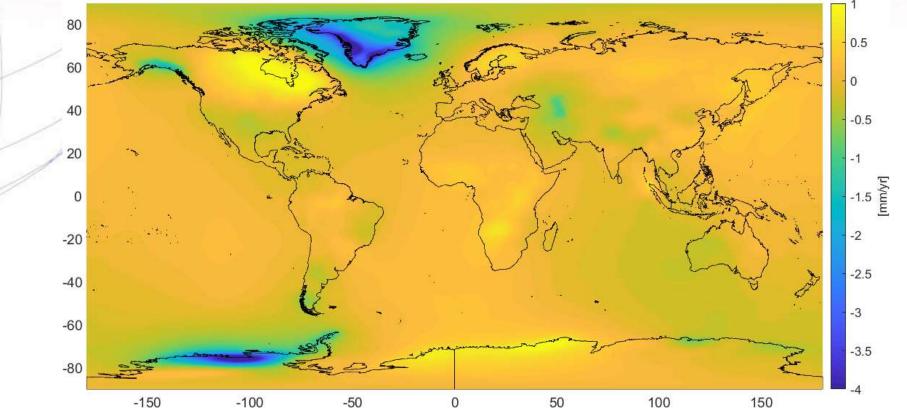
What is GeMS?

- Motivation
- Causes of Geoid Change
- Temporal Frequency Signatures
- GeMS Products, Resolutions, Updates



GeMS

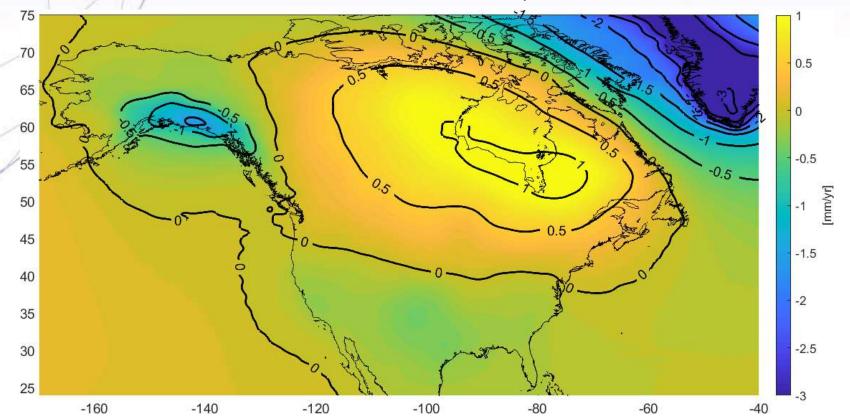
- Geoid Monitoring Service
- NGS Project to estimate time-dependent quantities and incorporate into vertical reference system (NAPGD 2022)
- Quantities: \dot{N} , $\dot{\Delta g}$, \dot{H} , \dot{W} , $\dot{\eta}$, $\dot{\xi}$



Geoid Time Rate of Change - secular trend from GRACE (NASA GSFC mascon v02.4, Luthcke, et al. 2013))

Motivation.

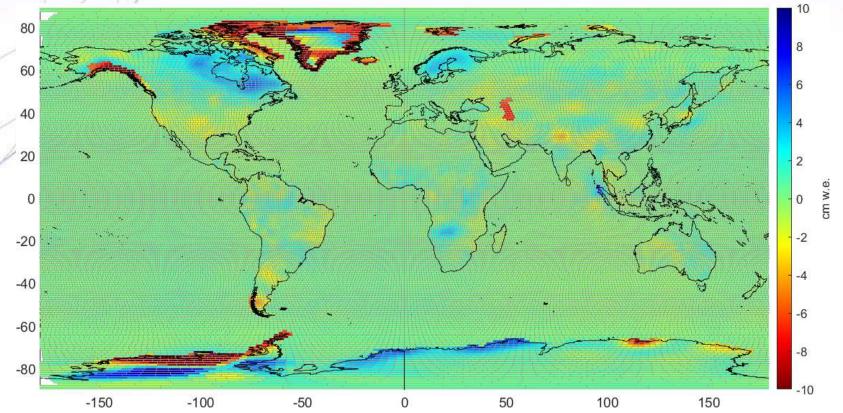
- Mission is to define the National Spatial Reference System (NSRS)
- Maintain the NSRS at the most accurate level as possible
- Systematic effects at 0.5 mm/yr need to be accounted for
- Continuation of GRAV-D (Phase 1 Airborne, Phase 2 – GeMS)



Geoid Time Rate of Change – secular trend from GRACE (NASA GSFC mascon v02.4, Luthcke, et al. 2013))

Causes of Geoid Change

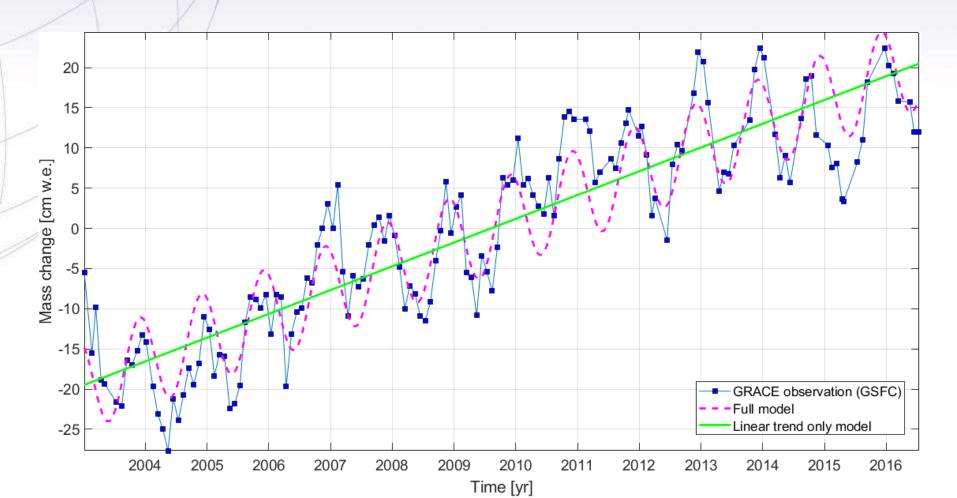
- Any mass change or redistribution
 - Glacial isostatic adjustment (GIA)
 - present day ice-mass changes
 - changes in hydrology (including ground water storage, snow, etc.)
 - large earthquakes
 - volcanic eruptions



Mass Change in cm water equivalent (cm w.e.) – secular trend from GRACE (NASA GSFC mascon v02.4, Luthcke, et al. 2013))

Looking at one of the mascons....

- Monthly time series from GRACE/GRACE-FO
- Temporal signatures: trend, sinusoids, instantaneous jump, (& residual)

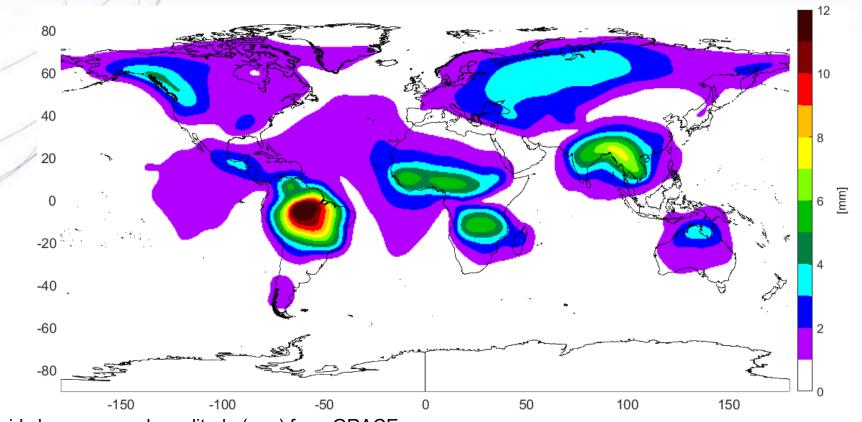


Temporal Frequency Signatures

- Secular (trend):
 - Long term shape change of the geoid
- Annual (sinusoid):
 - Geophysical processes that occur with periods of 1 year
- Sub-annual (sinusoids):
 - Can implement as much as one likes:
 - Periods with $\frac{1}{2}, \frac{1}{3}, \frac{1}{4}, \frac{1}{5}, \frac{1}{6}, \dots$ years
- Episodic (Instantaneous Jumps)

Annual Amplitude

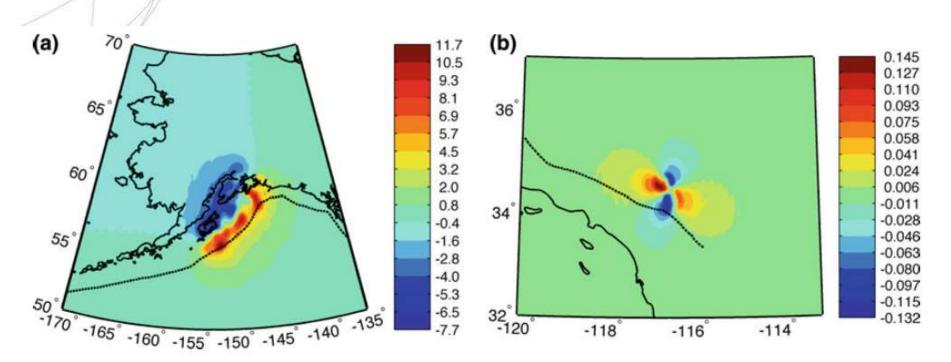
- Seasonal geoid model
 - Amplitudes are only 4-5 mm in North America
 - Amazon River basin in South
 America has 10+ mm



Geoid change annual amplitude (mm) from GRACE

Episodic Events

- Earthquakes, Volcanoes, Landslides...
 - Case by case
 - Possibly warrant a geodetic response
 - Very rarely occur at levels of significance
 - 1992 Landers M7.3 Earthquake produced ~0.1 mm
 - 1964 Alaska M9.2 had ~10 mm



Modeled geoid change in mm for (a) the 1964 Alaska earthquake and (b) the 1992 Landers earthquake. (from Jacob, et al., 2012)

GeMS Products:

Relationship to NSRS Modernization

The Old:

The New:

Orthometric **Heights**

NAVD 88

The North American-Pacific Geopotential

PRVD 02

Datum of 2022 (NAPGD2022)

VIVD09

- Will include GEOID2022

Normal Orthometric -Heights

ASVD02

Static Geoid Model (SGEOID2022)

NMVD03

Dynamic Geoid Model (DGEOID2022)

GUVD04

DEFLEC2022

SDEFLEC2022

Dynamic IGLD 85 Heights

DDEFLEC2022

IGSN71 Gravity

GRAV2022

SGRAV022 DGRAV2022

Geoid GEOID 12B **Undulations**

DEM2022

Deflections of DEFLEC 12B the Vertical

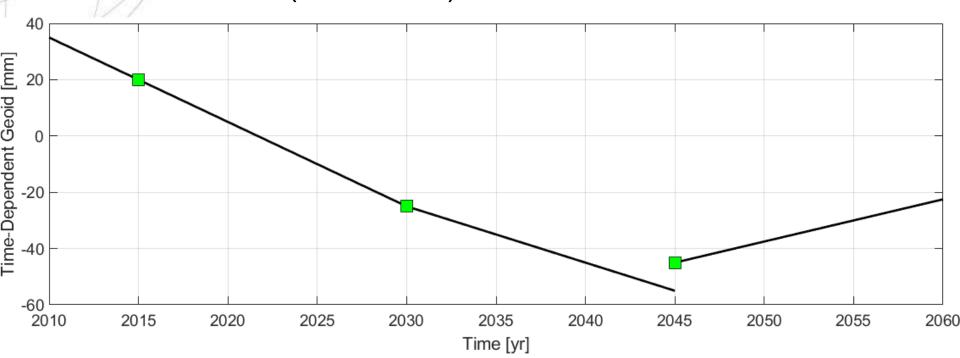
SDEM2022

DDEM2022

IGLD 2020

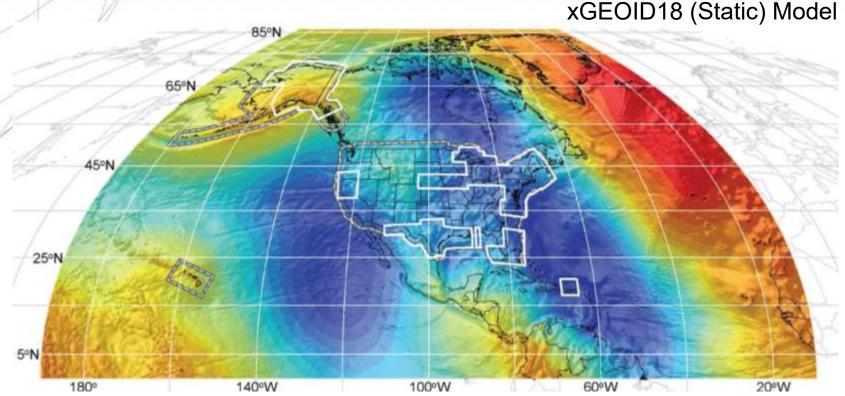
GeMS Products, Resolutions, & Updates

- Updates to the GeMS Model:
 - Forward looking model (v2 will incorporate v1...)
 - Patches are possible to incorporate episodic events (at < 1' res.)



GeMS Products, Resolutions, & Updates

- Spatial resolution: 1'
- Extents: 0°-90°, 170° 350° with smaller grids over Guam/CNMI and American Samoa



Questions?

Kevin M. Ahlgren, PhD +1-240-533-9894 kevin.ahlgren@noaa.gov