







An Aid in Determining the Territorial Sea Baseline for Marine Cadastre using Satellite-Derived Bathymetry

Kelvin Kang Wee TANG, Mohd Razali MAHMUD, Malaysia; Alhaji HUSSAINI and Auwal Garba ABUBAKAR, Nigeria







"Geospatial Information for a Smarter Life and Environmental Resilience"

INTROPUCTION **Revolution** in Hydrographic Surveying

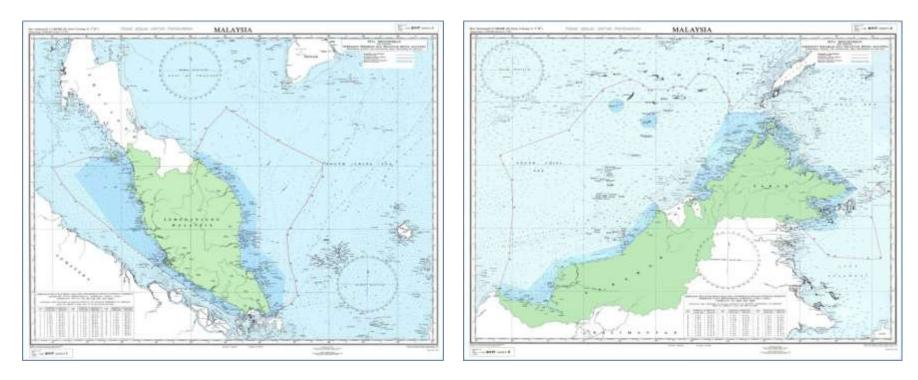








Malaysia's Sovereignty and Jurisdiction







esri **Strinum sponsors**

THE SCIENCE OF WHER

"Geospatial Information for a Smarter Life and Environmental Resilience"

Rapid Development in Coastal Zone - Marine Cadastre Initiative









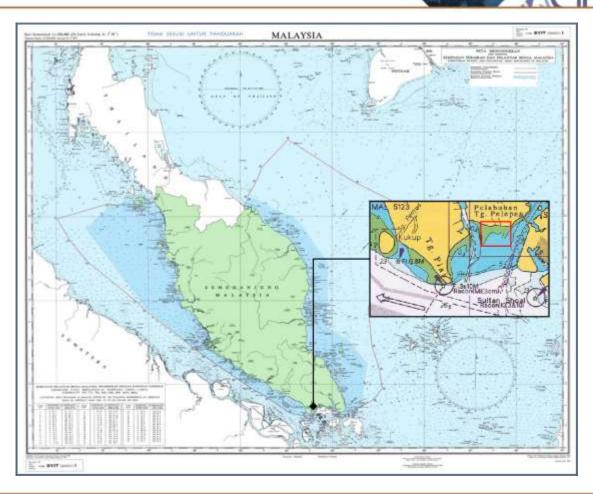


ORGANISED BY



"Geospatial Information for a Smarter Life and Environmental Resilience"

Study Area - Southwest of Johor State, Malaysia





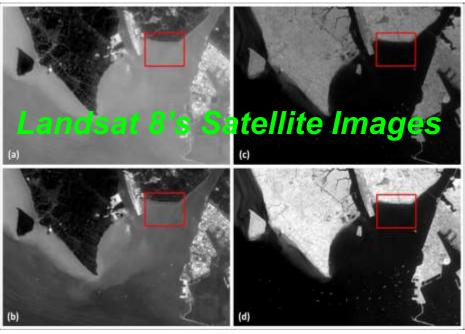
PLATINUM SPONSORS es

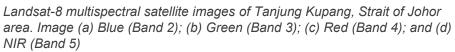
THE SCIENCE OF WHERE

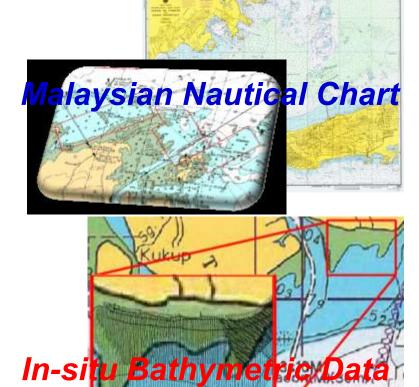


"Geospatial Information for a Smarter Life and Environmental Resilience"

Data & Materials







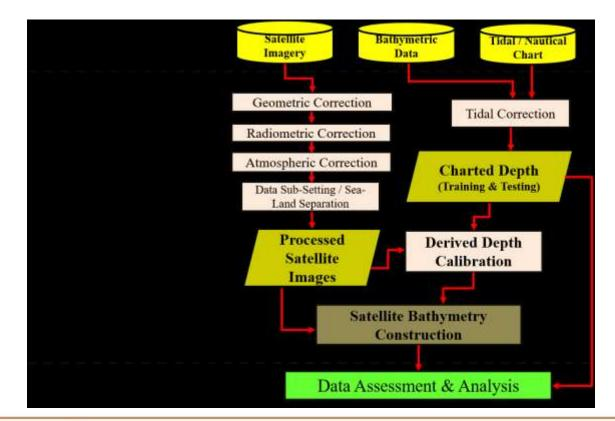






"Geospatial Information for a Smarter Life and Environmental Resilience"

General Process Flow











GENERATION OF LOW-WATER LINE

- This study makes an attempt to determine the seabed topography over the shallow and turbid coastal region via empirical approach purposed by:
 - Dierssen et al. (2003)

$$Z = m_0 * \ln \left[\frac{n R_w(\lambda_i)}{n R_w(\lambda_j)} \right] + m_1$$

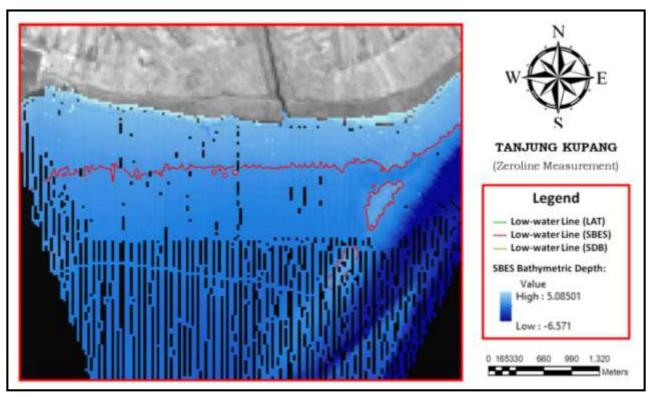
This model applies the fundamental Principle of Beer-Lambert Law, intensity of light decreases exponentially between a pair of water-penetrating wavelengths with depth. Theoretically, the linear inversion approach is able to empirically deriving the relationship between a pair of water-penetrating wavelengths.





"Geospatial Information for a Smarter Life and Environmental Resilience"

RESULT & ANALYSIS

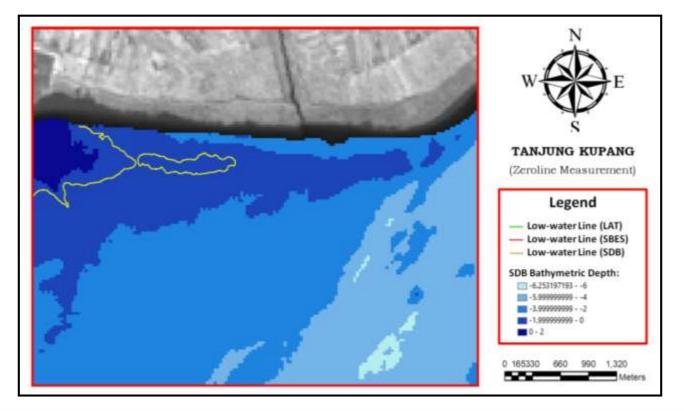


ORGANISED BY



"Geospatial Information for a Smarter Life and Environmental Resilience"

RESULT & ANALYSIS



ORGANISED BY

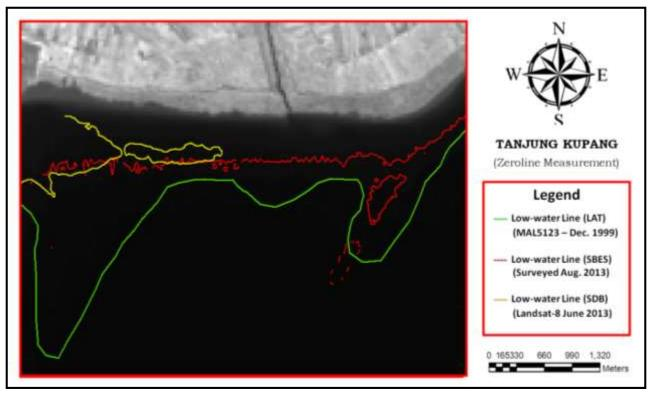


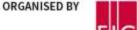
esri **Strimble**

THE SCIENCE OF WHERE

"Geospatial Information for a Smarter Life and Environmental Resilience"

RESULT & ANALYSIS







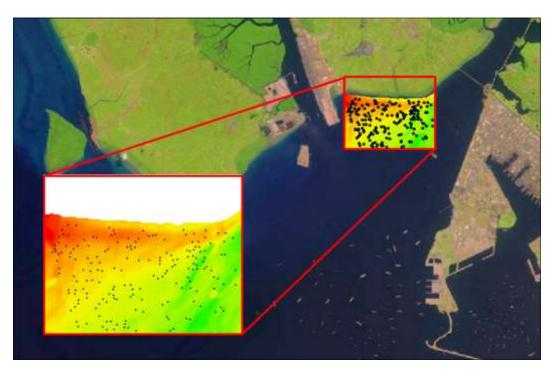
PLATINUM SPONSORS

THE SCIENCE OF WHERE





Data Accessment



1,367 selected SBES bathymetric data for depth validations.











Data Accessment

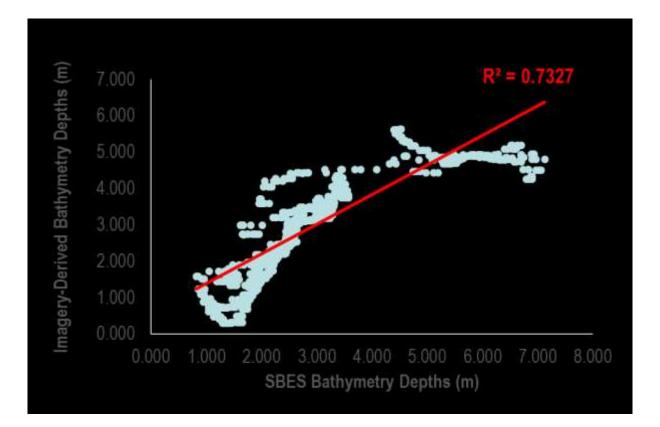
Statistical results based on Dierssen et al.'s SDB model

Dierssen et al.'s SDB Model	
Correlation of Determination (r ²)	0.7324
Correlation Coefficient (r)	0.85





"Geospatial Information for a Smarter Life and Environmental Resilience"



Accuracy Assessment: Coefficient of Determination (R²) from Dierssen et al.'s Model



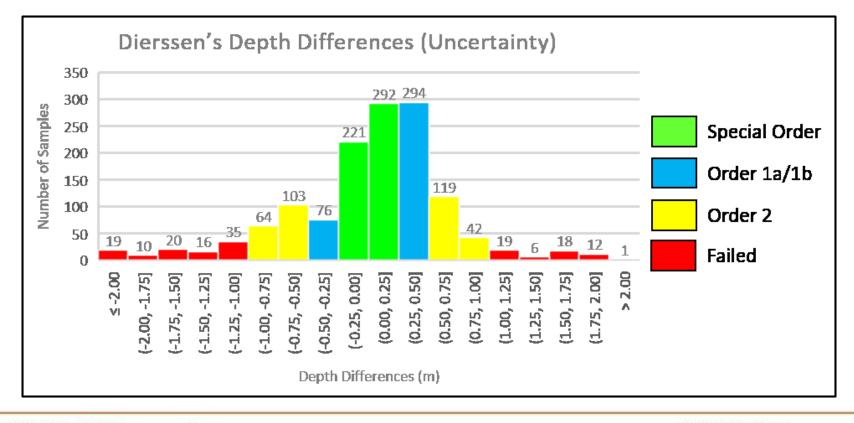
THEFT







Data Accessment



ORGANISED BY







CONCLUSION

- This study examines usability of imagery-derived bathymetry approach to extract bathymetric information and eventually determine the low-water line in the southwest of Johor state in Malaysia.
- In general, this study has enlightened that the imagery-derived bathymetry's empirical approach is possible to provide realistic seabed terrain profiles and three-dimensional quantitative information on shoreline position.
- Satellite bathymetric mapping is an innovative solution to supplement the traditional vessel-based survey techniques. It can be consider as an alternative tool in determining the low-water line at the ultra-shallow water areas, which are often inaccessible for vessel-based acoustic sounding approach.



PLATINUM SPONSORS

IF SCIENCE OF WHEE



REFERENCE

- Abdullah, A., Omar, A. H., Chan, K. L., Mat Arof, X., Jamil, H., & Teng, C. H. (2014). *The development of marine cadastre conceptual model for Malaysia*. Paper presented at FIG Congress 2014, Kuala Lumpur, Malaysia.
- Bramante, J. F., Raju, D. K., & Sin, T. M. (2013). Multispectral derivation of bathymetry in Singapore's shallow, turbid waters. *International journal of remote sensing*, *34*(6), 2070-2088.
- Dierssen, H. M., Zimmerman, R. C., Leathers, R. A., Downes, T. V., & Davis, C. O. (2003). Ocean color remote sensing of seagrass and bathymetry in the Bahamas Banks by high-resolution airborne imagery. *Limnology and Oceanography, 48*(1part2), 444-455.
- Gao, J. (2009). Bathymetric mapping by means of remote sensing: methods, accuracy and limitations. *Progress in Physical Geography*, 33(1), 103-116.
- Hamylton, S. M., Hedley, J. D., & Beaman, R. J. (2015). Derivation of high-resolution bathymetry from multispectral satellite imagery: a comparison of empirical and optimisation methods through geographical error analysis. *Remote Sensing*, 7(12), 16257-16273. doi:10.3390/rs71215829
- Jawak, S. D., Vadlamani, S. S., & Luis, A. J. (2015). A synoptic review on deriving bathymetry information using remote sensing technologies: models, methods and comparisons. *Advances in Remote Sensing*, 4(02), 147.
- Nazirah, M. A. & Abdullah, H., O. (2014). Developing boundary demarcation guideline for marine cadastre survey. *Buletin Geospatial Sektor Awam*. Edisi 2/2014, 21-29.

ORGANISED BY





"Geospatial Information for a Smarter Life and Environmental Resilience"

- Pacheco, A., Horta, J., Loureiro, C., & Ferreira, Ó. (2015). Retrieval of nearshore bathymetry from Landsat 8 images: a tool for coastal monitoring in shallow waters. *Remote sensing of environment, 159*, 102-116.
- Pe'eri, S., Parrish, C., Azuike, C., Alexander, L., & Armstrong, A. (2014). Satellite remote sensing as a reconnaissance tool for assessing nautical chart adequacy and completeness. *Marine Geodesy*, *37*(3), 293-314. doi:10.1080/01490419.2014.902880
- Said, N. M., Mahmud, M. R., & Hasan, R. C. (2017). Satellite-derived bathymetry: Accuracy assessment on depths derivation algorithm for shallow water area. *International Archives of the Photogrammetry, Remote Sensing & Spatial Information Sciences*, 42.
- Sánchez-Carnero, N., Ojeda-Zujar, J., Rodríguez-Pérez, D., & Marquez-Perez, J. (2014). Assessment of different models for bathymetry calculation using SPOT multispectral images in a high-turbidity area: the mouth of the Guadiana Estuary. *International journal of remote sensing*, *35*(2), 493-514.
- Stumpf, R. P., Holderied, K., & Sinclair, M. (2003). Determination of water depth with high-resolution satellite imagery over variable bottom types. *Limnology and Oceanography*, 48(1), 547-556.
- Su, H. B., Liu, H. X., & Heyman, W. D. (2008). Automated derivation of bathymetric information from multi-spectral satellite imagery using a non-linear inversion model. *Marine Geodesy*, 31(4), 281-298. doi:Pii 90637241710.1080/01490410802466652
- Tang, K. K. W. and Mahmud, M. R. (2018). Imagery-derived bathymetry in strait of johor's turbid waters using multispectral images, Int. Arch. Photogramm. Remote Sens. Spatial Inf. Sci., XLII-4/W9, 139-145, https://doi.org/10.5194/isprs-archives-XLII-4-W9-139-2018, 2018.
- Zheng, G., Chen, F., & Shen, Y. (2017). Detecting the water depth of the South China Sea reef area from WorldView-2 satellite imagery. Earth Science Informatics, 10(3), 331-337.

ORGANISED BY







ACKNOWLEDGEMENT

The authors would like to thank the Department of Survey and Mapping Malaysia (DSMM), Ministry of Water, Land and Natural Resources (KATS); GeoCoastal Research Unit, Geospatial Imaging and Information Research Group (GI2RG); and Faculty of Built Environment and Surveying (FABU), Universiti Teknologi Malaysia (UTM). This research would not have been possible without their technical supports and financial aids under Research University Grant (Vote Number: Q.J130000.2527.17H97).







"Geospatial Information for a Smarter Life and Environmental Resilience"





PLATINUM SPONSORS



ORGANISED BY

TIMETERS